WILEY Online Proofing System

Enabling the Adobe PDF Viewer

In order to proof your article Adobe Reader or Adobe Acrobat needs to be your browser's default PDF viewer. See how to set this up for Internet Explorer, Firefox, and Safari at <u>https://helpx.adobe.com/acrobat/using/display-pdf-in-browser.html</u>

Google Chrome and Microsoft Edge do not support Adobe Reader or Adobe Acrobat as a PDF Viewer. We recommend using Internet Explorer, Firefox, or Safari.

- **1.** Mark your corrections, changes, and query responses using the Annotation Tools outlined on the next 2 pages.
- 2. Save your proof corrections by clicking the "Publish Comments" button in the yellow banner above. Corrections don't have to be marked in one sitting. You can publish comments and log back in at a later time to add and publish more comments before you click the "Complete Proof Review" button.
- **3.** When your proof review is complete we recommend you download a copy of your annotated proof for reference in any future correspondence concerning the article before publication. You can do this by clicking on the icon to the right of the 'Publish Comments' button and selecting 'Save as Archive Copy...'.

IMPORTANT: Did you reply to all queries listed on the Author Query Form appearing before your proof? **IMPORTANT:** Did you click the "Publish Comments" button to save all your corrections? Any unpublished comments will be lost.

IMPORTANT: Once you click "Complete Proof Review" you will not be able to add or publish additional corrections.

4. When your proof review is complete and all corrections have been published to the server by clicking the "Publish Comments" button, please click the "Complete Proof Review" button appearing above the proof in your web browser window.





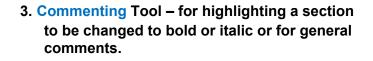


Save as Archive Copy. Work Offline

USING e-ANNOTATION TOOLS FOR ELECTRONIC PROOF CORRECTION

Required software to e-Annotate PDFs: <u>Adobe Acrobat Professional</u> or <u>Adobe Reader</u> (version 11 or above). (Note that this document uses screenshots from <u>Adobe Reader DC.)</u> The latest version of Acrobat Reader can be downloaded for free at: <u>http://get.adobe.com/reader/</u>

Once you have Acrobat Reader open on your computer, click of (right-hand panel or under the Tools menu). This will open up a ribbon panel at the top of the document. Us a comment in the right-hand panel. The tools you will use for at are shown below: Comment • $\bigcirc \mathscr{A} \stackrel{T}{=} \stackrel{T}{$	sing a tool will place nnotating your proof Comment ←
 1. Replace (Ins) Tool – for replacing text. Strikes a line through text and opens up a text box where replacement text can be entered. How to use it: Highlight a word or sentence. Click on Type the replacement text into the blue box that appears. 	 2. Strikethrough (Del) Tool – for deleting text. This Strikes a red line through text that is to be deleted. How to use it: Highlight a word or sentence. Click on T. The text will be struck out in red.
appears. Ige of nutritional conditions, and familiar events are initored in populations of relatively homogeneous single n of <u>Soccharomyces</u> [0], and is initiated after istaddon Reply X inducer of meiosis) [3] if functions as a repre repression, the geness pression, and <i>RGR1</i> arrays II mediator suburo osome density [8]. SIN irectly or indirectly re	 experimental data if available. For OREs to be had to meet all of the following criteria: 1. Small size (35-250 amino acids). 2. Absence of similarity to known proteins. 3. Absence of functional data which could not the real overlapping gene. 4. Greater than 25% overlap at the N-termin terminus with another coding feature; ove both ends; or ORF containing a tRNA.





Use these 2 tools to highlight the text where a comment is then made.

<u>How to use it:</u>

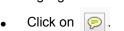
- Click on 🖌 .
- Click and drag over the text you need to highlight for the comment you will add.

- Insert Tool for inserting missing text at specific points in the text.
 - T_a Mark open can b

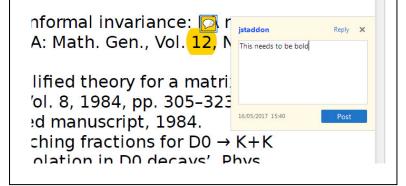
Marks an insertion point in the text and opens up a text box where comments can be entered.

How to use it:

- Click on T_{a} .
- Click at the point in the proof where the comment



- Click close to the text you just highlighted.
- Type any instructions regarding the text to be altered into the box that appears.

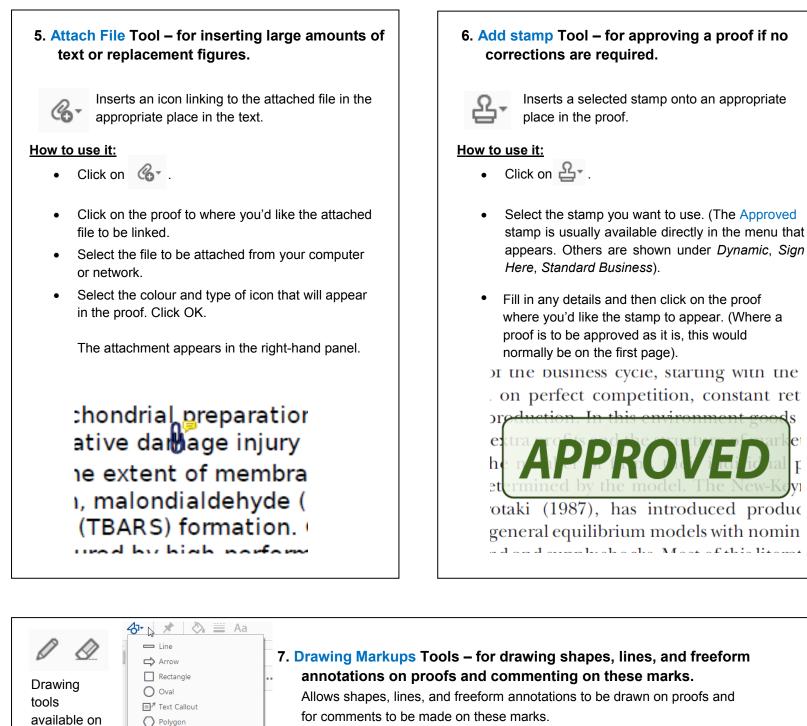


- should be inserted.
- Type the comment into the box that appears.

Meiosis has a central role eukaryotes, paccharom analysis of meiosis, esp by a simple change of n	in the sexual repro jstaddon	duction of nearly a	all or det or trigg its are
conveniently monitored cells. Sporulation of Sac cell, the a/α cell, and is of a fermentable carbor sporulation and are refe 2b]. Transcription of me meiosis, in S. cerevisiae	Yeast,		us sin ne typ the a only d c gen tion o ional
activator, IME1 (<u>in</u> ducer of the gene RME1 functi	05/05/2017 15:57	Post	ne pro DNA-l
Rmelp to exert repressi of GAL1 gene expression)	and <i>RGR1</i> are requ	ired [1, 2, 3, 7]. []	ve reç nese ge

WILEY

USING e-ANNOTATION TOOLS FOR ELECTRONIC PROOF CORRECTION



<u>How to use it:</u>

comment

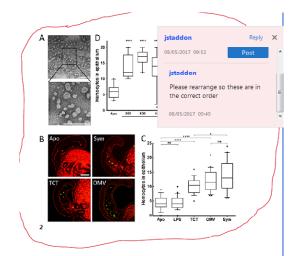
ribbon

• Click on one of the shapes in the Drawing Markups section.

Expand Drawing Tools

Cloud Connected Lines

- Click on the proof at the relevant point and draw the selected shape with the cursor.
- To add a comment to the drawn shape, right-click on shape and select *Open Pop-up Note.*
- Type any text in the red box that appears.



For further information on how to annotate proofs, click on the Help menu to reveal a list of further options:

_	n	
	L D	

Online Support F1 Welcome... Image: Comparison of the second second

AUTHOR QUERY FORM

Dear Author,

During the preparation of your manuscript for publication, the questions listed below have arisen. Please attend to these matters and return this form with your proof.

Many thanks for your assistance.

Query References	Query	Remarks
01	Please confirm that given names (red) and surnames/family names (green) have been identified correctly.	
Q2	Please check if link to ORCID is correct.	
Q3	Please check that authors and their affiliations are correct.	
Q4	Please provide the Department names for affiliations 1 and 2.	
Q5	Please provide street details for all the affiliations.	
Q6	OrgDiv is required as per journal style. Please provide.	
Q7	Please provide the Japanese abstract for the article.	
Q8	Scotese & McKerrow, 1995 has not been included in the Reference list, please supply full publication details.	
Q9	Wilde and Berry (1984) has not been included in the Reference list, please supply full publication details.	
Q10	Please define FAD	
QII	Chen et al., 1996 has not been included in the Reference list, please supply full publication details.	
QIE	Please provide the name of the publisher and location (city, state/country) of the publisher's name for reference Boucot et al., 1995.	
<u>Q13</u>	Please provide the location (city, state/country) of the publisher's name for reference Chen and Rong, 1992.	
Q14	Please provide the "volume number" for reference Chen et al., 1999.	
Q15	Please provide the name of the publisher and location (city, state/country) of the publisher's name for reference Dunham, 1962.	
<u>Q16</u>	Please provide the name of the publisher and location (city, state/country) of the publisher's name for reference Wilde, 1991.	

Funding Info Query Form

Please confirm that the funding sponsor list below was correctly extracted from your article: that it includes all funders and that the text has been matched to the correct FundRef Registry organization names. If no FundRef Registry organization name has been identified, it may be that the funder was not found in the FundRef registry, or there are multiple funders matched in the FundRef registry. If a name was not found in the FundRef registry, it may not be the canonical name form, it may be a program name rather than an organization name, or it may be an organization not yet included in FundRef Registry. If you know of another name form or a parent organization name for a "not found" item on this list below, please share that information.

Funding Agency	FundRef Organization Name
National Natural Science Foundation of China	National Natural Science Foundation of China;
special fund for strategic pilot technology Chinese Academy of Sciences	"Not Found";
NNSF	"Not Found";
Chinese Academy of Sciences	Chinese Academy of Sciences

	Journal Code	Article ID	Dispatch: 12-APR-18	CE:
[®] SPi	IAR	12259	No. of Pages: 12	ME:

Revised: 14 March 2018

Received: 2 December 2017

Accepted: 19 March 2018

DOI: 10.1111/iar.12259

WILEY Island Arc

56

57

58

59

60

61

62

63

64

65

66

67

68

69

70 71

72

73

74

75

76

77

78

79

80

81

82

83

84

85

86

87

88

89

90

91

92

93

94

95

96

97

98 99

100

101

102

103

104

105

107

108 109

106 **Q**8

RESEARCH ARTICLE

Upper Ordovician continuous lithological succession in outer-shelf facies, Yangtze Platform, South China: Facies changes and oceanographic reconstruction up to the Late **Ordovician Hirnantian glaciation**

Shenyang Yu^{1,2} | Qing Chen¹ | Stephen Kershaw³ | Yue Li¹ | Chao Li

¹Key Laboratory of Economic Stratigraphy and Palaeogeography (NIGP, CAS), Nanjing Institute of Geology and Paleontology, Chinese Academy of Sciences, Nanjing, 210008. China

²University of Science and Technology of China, Hefei, 230026, China

- ³Department of Life Sciences, Halsbury
- Building, Brunel University, Uxbridge, UB8 3PH. UK
- Correspondence
- Yue Li, Key Laboratory of Economic
- Stratigraphy and Palaeogeography (NIGP,
- CAS), Nanjing Institute of Geology and
- Paleontology, Chinese Academy of Sciences,
- Nanjing 210008, China.
- Email: yueli@nigpas.ac.cn

Funding information

- National Natural Science Foundation of China. Grant/Award Number: 41290260; special fund
- for strategic pilot technology Chinese
- Academy of Sciences, Grant/Award Number:
- XDB10010102: NNSF. Grant/Award
- Numbers: 41290260, 41521061, 41372022;
- Chinese Academy of Sciences Grant/Award
- Numbers: XDB10010104, XDB10010102, XDB10010503

49

50

51

Ordovician sequences at Huanghuachang, northern Yichang City of Hubei Province, Central China, are representative of an outer-shelf setting of the Yangtze epicontinental sea, South China Block. Continuous drill cores of the Well Yihuang 1 penetrated the Upper Ordovician units of the Miaopo, Pagoda, Linhsiang, Wufeng, and Kuanyinchiao Formations in ascending order. Such a continuous succession gives valuable insights into environmental changes and an extinction event through Late Ordovician time. Results suggest that sluggish circulation and oligotrophic conditions were characteristic of the region from Sandbian to early Hirnantian Epochs of the Late Ordovician. Thin-bedded limestones within the Miaopo Formation shales and nodular limestones of the Pagoda and Linhsiang Formations are mainly wackestones and mudstones with sparse and fine-grained trilobite, cephalopod, gastropod, ostracod, and crinoid bioclasts with rare brachiopod and bivalve bioclasts, further showing gradual decreasing in abundance and grain size upwards through the succession. Such biological and lithological changes are interpreted as a trend towards a deeper and calmer seafloor below storm wave-base. The Kwangsian Orogeny of the late Katian Epoch altered the geography of the region, creating a large embayment in the area of the Well Yihuang 1 core. Thus the sequence developed upwards to the Wufeng Formation graptolitic black shales consistent with formation in a dysoxic and stagnant embayment that excluded carbonate production and benthic biota, but ideal for preservation of planktic graptolite fossils. Bioclastic packstone and quartz grain lenses interlayered with the black shales are occasionally sourced from southeastward shallow submarine highs closed to the Cathaysian Land. Change from this interpreted sluggish ocean circulation affecting the ocean floor was delayed to the early Hirnantian Epoch, when active circulation is related to the onset of the latest Ordovician glaciation which resulted in an oxygenated ocean floor during regression, favorable for the thriving shelly Hirnantia Fauna.

KEYWORDS

environmental parameters, microfacies, outer-shelf of the Yangtze epicontinental sea, South China block, Upper Ordovician

1 | INTRODUCTION

The Yangtze epicontinental sea covered most of the isolated South China Block, which was located in the subtropical to tropical belt, within 30° south latitude to 30° north latitude of peri-Gondwana

during the Late Ordovician to Early Silurian periods (e.g. Boucot, Chen, & Scotese, 1995; X. Chen & Rong, 1992; X. Chen, Zhou, & Fan, 2010; Copper, 2002; Melchin, Mitchell, Holmden, & Štorch, 2013; Scotese & McKerrow, 1990, 1995; Torsvik & Cocks, 2013). Tectonic uplift beginning in the Sandbian Epoch and developing through the

Katian Epoch of the Late Ordovician Period reduced the size of the 1 2 sedimentary basin (Figure 1). The Kwangsian Orogeny, northwestward 3 expansion of Cathaysian Land from the southeast together with uplift 4 from Chengdu Land in the west and Dian-Qian-Gui Land in the south-5 west of the Yangtze epicontinental sea exposed some marine areas 6 above sea level (X. Chen et al., 2014; X. Chen & Mitchell, 1996; 7 X. Chen, Zhang, Fan, Tang, & Sun, 2012; Rong et al., 2003). Global 8 cooling and extinction events took place in the Hirnantian Stage of 9 the latest Ordovician Period (Harper, Hammarlund, & Rasmussen, 10 2013) and eliminated many taxa of marine invertebrate animals 11 (Jablonski, 1991; Sheehan, 2001). Biotic and geochemical evidence 12 based on high-resolution stratigraphic schemes from the South China 13 Block shows that sea-level fluctuation, climatic shifts and tectonic 14 movement were key factors in controlling litho- and biofacies (e.g. X. 15 Chen et al., 2000; X. Chen, Rong, Li, & Boucot, 2004; Cheng & Wang, 16 1991; Feng, Yu, Fang, & Bian, 1993; Y. Li & Kershaw, 2003; Y. Liu, Li, 17 Algeo, Fan, & Peng, 2016; Munnecke, Zhang, Liu, & Cheng, 2011; 18 Rong, 1984; Rong & Chen, 1987; Rong, Chen, & Harper, 2002; Yan, 19 Chen, Wang, & Wang, 2010; Yang et al., 2016; T. S. Zhang, Kershaw, 20 Wan, & Lan, 2000; L. Zhou et al., 2011).

Ordovician sequences dominated by carbonates widely distributed in the northern Yichang District of western Hubei Province are representatives of nearly continuous deposition in outer-shelf environments on the Yangtze epicontinental sea favorable for classic paleontological, stratigraphic and palaeoenvironmental investigations (e.g. X. Chen & Qiu, 1986; Lee & Chao, 1924; Mu, Zhu, Lin, & Wu, 1984; W. T. Zhang, 1962; Zeng et al., 1987). The Huanghuachang and Wangiiawan North sections in this region are well-known as Global

21

22

23

24

25

26

27

28

31

37

39

41

53

54

55

Stratotype Section and Points (GSSPs) for the Dapingian of the lower 56 57 Middle Ordovician and Hirnantian of the uppermost Ordovician respectively (X. Chen et al., 2006; X. F. Wang et al., 2005). Both litho-58 59 logical and paleontological data suggest an outer-shelf setting less in terrigenous supplement and idealized for insight evolutionary pattern 60 61 of Ordovician biota in aspects of biodiversity and abundance. Earlier 62 literature focused mainly on paleontological, biostratigraphic and geo-63 chemical analyses (e.g. X. Chen et al., 1999; Fan et al., 2011; Fan, 64 Peng, & Melchin, 2009; J. Li, Thomas, & Yan, 2014; Yan, Chen, Wang, 65 Wang, & Wang, 2009). Nevertheless, lithological microfacies and their 66 environmental parameters have been given less attention.

67 Organic-matter rich black shales that occur throughout the 68 Ordovician-Silurian transition from the outer-shelf area and are con-69 sidered hot spots for economic geology in China because of their 70 shale gas significance (S. B. Chen et al., 2011; C. Liang et al., 2016; 71 S. G. Liu, 2013). The drilling project of the Well Yihuang 1 at Huan-72 ghuachang Town was carried out in 2014. Yi means Yichang District; 73 huang means Huanghuachang, a small town situated in the northern 74 suburb of Yichang City (30°52′50.05″N, 111°24′0.94″E, Figure 1). 75 This new drill core material aids assessment both for petrologic data 76 and palaeoenvironmental parameters of shale gas. The aim of this 77 study is to characterize the bio- and lithofacies changes throughout 78 the Upper Ordovician in a single, almost continuous section of a well 79 core located in the centre of the Yangtze epicontinental sea, allowing 80 more complete understanding of the synergetic evolution between 81 biota and oceanographic background than has been previously 82 achieved. The extent to which these tectonic and biotic events 83 affected the regional environments in outer-shelf settings of the 84

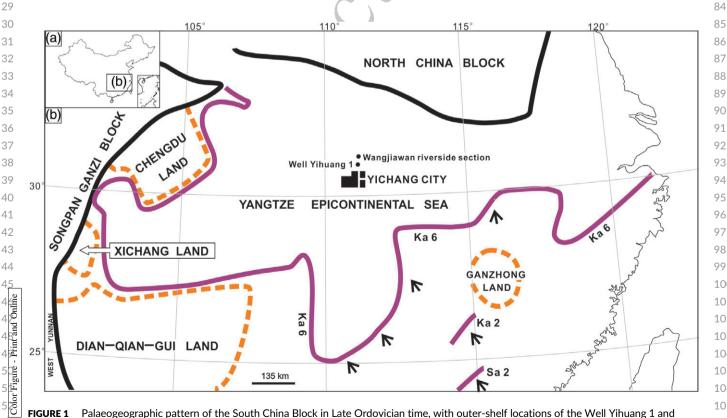


FIGURE 1 Palaeogeographic pattern of the South China Block in Late Ordovician time, with outer-shelf locations of the Well Yihuang 1 and Wangjiawan riverside section. Migrations of shorelines surrounding Yangtze epicontinental sea (marked by arrows) are after X. Chen, Fan, Chen, Tang, and Hou (2014), their biostratigraphic dating by graptolitic zonations respectively marked: Sa2, Climacograptus bicornis Biozone, middle Sandbian; Ka2, Diplacanthograptus spiniferus Biozone, early Katian; Ka6, Dicellograptus complexus Biozone, late Katian

2

3

4

5

6

7

8

9

10

11

12

40

41

42

43

44

45

46

Yangtze epicontinental sea during the Late Ordovician is the topic of this paper. Our results suggest that a low latitude but transgressional marine floor below storm wave-base was essentially unfavorable for concentrations of benthic fauna in advance of latest Ordovician glaciation; and further recognize truncation of oceanographic parameters from vertical gradients, sluggish circulation and oligotrophic conditions of pre-Hirnantian to ocean circulation of the Hirnantian in the study region.

2 | MATERIALS

Upper Ordovician deposits at Huanghuachang Town contain neither 13 sedimentary lacunae nor shallow intertidal indicators (Zeng et al., 14 1987). Their bio- and lithofacies of the sequences are implications for 15 evolutionary pattern in aspects of paleontology and palaeogeography 16 in a deep outer-shelf setting. The Well Yihuang 1 at this town pene-17 trates 72 m of drilling depth from the upper Kuniutan Formation 18 19 (upper Darriwilian of Middle Ordovician, the deepest drilling level) to the lower Lungmachi Formation (Llandovery, Silurian). Strata at Well 20 21 Yihuang 1 dip gently, thus, the depth of the drilling cores is approxi-22 mately equal to their measured thicknesses. Upper Ordovician 23 Miaopo, Pagoda, Linhsiang, Wufeng and Kuanyinchiao Formations in 24 ascending order of the well are condensed with total thicknesses less 25 than 40 m (Figure 2). Drill cores can be biostratigraphically and lithos-26 tratigraphically correlated with the nearby outcrops described by Zeng 27 et al., (1987, shown on the left side of the Figure 2). Age-dating of the 28 lithological units through the Upper Ordovician formations described 29 below correspond to the current international standard of the Upper 30 Ordovician (Cohen, Finney, Gibbard, & Fan, 2013). Zeng et al. (1987) 31 listed macrofossils, which were easily collected from outcrop but diffi-32 cult from cores. Therefore, bioclastic components of the Upper Ordovician from the well in the Figure 2 are based on our microfacies 34 identification. Altogether 53 samples, mainly of bioclastic limestones, 35 were collected from the core for thin section study; their sampling 36 horizons and summarized bioclastic components are marked in 37 Figure 2. Terminology for limestone classification follows Dunham (1962) and Flügel (2004); lithologic features concerning palaeoenvir-39 onmental parameters are described as follows.

3 | LITHOLOGICAL SUCCESSIONS OF THE UPPER ORDOVICIAN IN WELL YIHUANG 1

3.1 | Miaopo Formation

The Miaopo Formation dominated by dark shelly-rich shales interlami-47 nated by limestone lenses could be assigned to the Pycodus serra, 48 Pycodus anserinus and Baltoniodus alobatus conodont biozones or 49 upper 'Hestedograptus teretiusculus' and Nemagraptus gracilis graptoli-50 tic biozones in ascending order, nevertheless, its main parts are of 51 early Sandbian age (An, 1987; X. Chen, Bergstrom, Zhang, Goldman, & 52 53 Chen, 2011; Ding, Chen, Zhang, Cao, & Bao, 1993; Z. H. Wang, Berg-54 strom, & Lane, 1996; Z. H. Wang, Bergstrom, Ma, Song, & Zhang, 55 2015; X. F. Wang, Ni, & Zhou, 1980; Zeng et al., 1983). This formation is 1.98 m thick (depth: 74.00-75.98 m) in Well Yihuang 1. Well-56 57 preserved trilobites, brachiopods, and cephalopods are generally 58 abundant in shales, but graptolites are sparse. Limestone lenses within 59 the shales are bioclastic wackestones with fragments of trilobites, gas-60 tropods, crinoids, ostracods, and brachiopods (Figure 3). Shelly fragments of the lower formation is poorly-sorted, some trilobite and 61 62 brachiopod shells are more than 0.8 mm in length (Figure 3a,b). Bio-63 clastic material from the middle and upper part of the formation are 64 moderately-sorted and finer in grain-sizes (Figure 3c-e); some gastro-65 pod shells are very thin and therefore easily broken (Figure 3a,c), 66 probably indicating some transportation. Organic burrows (Figure 3d) 67 indicate an oxygenated floor. X. Chen and Qiu (1986) suggested that 68 shales of the Miaopo Formation have limited spatial distributions 69 within intra-platform depressions of the Yangtze Platform surrounded 70 by equivalent limestone of the Datianba Formation; Song et al. (2017) 71 further outline a short-term and gentle transitional slope between the 72 formations. Foliomena Fauna (brachiopod) from the Miaopo Formation 73 in Yichang was considered as the indicator of marine-floor depth to 74 be Benthic Assemblage 4, below storm wave-base (Rong, Zhan, & 75 Harper, 1999).

-WILEY Island Arc

3.2 | Pagoda Formation

The Pagoda Formation limestones with its characteristic shrinkage 79 cracks of uncertain origin occupied almost the whole Yangtze epicon-80 tinental sea in a calm subtidal environment. Benthic macrofossils are 81 not abundant, but nektonic nautiloids (some very large up to 1 m) are 82 distinctive (Zeng et al., 1987). The formation could be subdivided stra-83 tigraphically using conodont biozones of the Hamarodus europaeus 84 and Protopanderodus insculptus zones in ascending order correlated to 85 middle Sandbian to early Katian age (An, 1982, 1987; X. Chen et al., 86 1995; X. Chen, Bergstrom, et al., 2011; Zeng et al., 1983; Zhan et al., 87 2016). The Pagoda Formation is 10.47 m thick (63.53 m to 74.00 m) 88 89 at Well Yihuang 1, dominated by grey to greyish brown medium-90 thick-bedded limestones intercalated with thin-bedded nodular lime-91 stones, which are partly shown in the Figure 4.

Bioclastic content is variable, and most of the unit is composed of92bioclastic wackestone (Figure 5a-d) interbedded with mudstones con-93taining less bioclastic material (Figure 5e-f) yielding poorly-sorted and94fine-medium sized fragments of trilobites, cephalopods, gastropod,95brachiopods, ostracod, and crinoids; some shelly taxa in the micritic96limestones are mostly broken and not identifiable. Burrows are sparse97(Figure 5f).98

Biotic evidence of nautiloids (J. Y. Chen, 1988), Foliomena fauna99(Rong et al., 1999; Zhan & Jin, 2005) and trilobites (Z. Q. Zhou, Zhou, &100Xiang, 2016; Z. Zhou et al., 2016) together with lithological features101of micritic-dominated facies without sedimentary structures formed in102a turbulent shallow belt (Zhan et al., 2016), suggests the depth of the103sedimentary basin was likely more than 100 m.104

3.3 | Linhsiang Formation

The Protopanderodus insculptus conodont Biozone and presence of108Nankinolithus (trilobite) indicates Linhsiang Formation to be the late109Katian (X. Chen et al., 1995; Chen, Bergstrom, et al., 2011; Zeng et al.,110

76

77

78

106

	9	ے		(Ze		ction al., 198	87)	tion	h		~	0	Je	W			huar		1 p			Cont	ina	Gr	ain
1	Period	Epoch	Age	Thickness	Lithology	Fossils	Bed	Formation	Depth	Sample	Lithology	Mudstone	Wackestone	Trilobite	Ostracod	Crinoid	Gastropod	Brachiopod	Cephalopod	Sponge Halvsis		Moderate 10	Mell Mell	Si mm 8.0 ×	ze mm 8.0 <
5 C.S.	Silurian	Llandovery	Rhuddanian	10 m		扶		Kuanyinchiao Lungmachi Fm. Fm.	40 m	• S53 • S52 • S51 • S50 • S49	/ /					_		_		-		_		_	
			Hirnantian			ේමයා මයා≫	- 51	tuanyinch Fm.		• S48 • S47 • S46						-		-		-		-		-	
			Hirna	E		⇔≯	50	Fm.	5 m	• S45 • S44 • S43 • S42 • S41		8													
				15		⇔≫	- 49	Wufeng	45	• S40 • S39 • S38	000 -000 -000	I		I	+						-	+		+	-
				1 [-	48			• S36		ţ		ŧ	ţ.	ŧ						ŧ	+	ļţ	
				110 m		-			50 m	•\$35 •\$34		Ţ		Ţ	ļ	Ţ						Ŧ	t	ļĮ	
		Ordovician			- 0 -		47	E		• S33 • S32	-0-0-0-0	ŧ		ŧ	ŧ	ŧ		+				ŧ		ŧ	
		Ordo		5 m				Ц	55 m	• S31 • S30		+	ŧ	ŧ	ŧ	ŧ	ŧ					ŧ		ŧ	
1	Ordovician			두			\square	Linhsiang	2	• S28	<u>9000000000000000000000000000000000000</u>	t	+ 1	ŧ	ŧ	+	ŧ		T	t	1	ŧ		ŧ	
	Ordo		Katian			A	46	Linhs		 \$27 \$26 \$25 \$24 		ŧ	Ť	Ţ	Ŧ	Ŧ	Ŧ		Ť		ľ	ŧ		Ŧ	
		ate	-	20 m		0			l60 m	• S23 • S22 • S21		ŧ		Ŧ	ŧ	ŧ	ŧ	÷				ŧ		ŧ	
		La				> >	\square			• S20 •S19 • S18		+	ŧ	ŧ	ŧ	+	ŧ					ŧ		ţ	
				25 m		\Rightarrow			65 m	• S17 • S16		ŧ	1	Ŧ	Ŧ	Ŧ	ļ					ł		ļ	
						•		Ľ.	9	•S15		ł		ł	ł	ł	t	t	ï		lt	'		ł	
							45	oda Fm.		• S14 • S13 • S12		_	ŧ	ŧ	ŧ	+++++++++++++++++++++++++++++++++++++++	ŧ	+	+		ļŧ			+	++
			_	30 m				Pagoda	170 m	• S11 • S10 • S9		+	ŧ	+	ŧ		ŧ	ŧ	2		+	ŧ		+	+
		Ordovician	andbian		-101-	0				• S8 • S7 • S6	- 0 -	+	ŧ	ŧ	ŧ	ŧ	ŧ	+	ŧ		ŧ	+			ŧ
			Se	35 m			44	Miaopo/ Fm.	75 m	• \$5 • \$4 • \$3 • \$2		•	÷	÷	÷	÷	÷		+		+	:		<u>+</u>	ŧ
		Middle				{} ∭ Kuni		1915		• S1	-101-		Ť	Ŧ	Ť	Ť	Ť	Ŧ			T	T			T
Ĺ	(F)				7	\bigcirc			 A		*	_					F		F	7	7		θρ		

FIGURE 2 Litho- and biofacies logs of the Well Yihuang 1 and nearby Huanghuachang section. Bioclast data are presence/absence records of these fossils. Types of limestones are shown in Figures 3 and 5-8, respectively. The small hyphens mean horizontal occurrences of the lithological contains; and the vertical lines mean contine occurrences of same lithological, biotical, and taphonomic features. Fm., formation

Prink and Online

gure

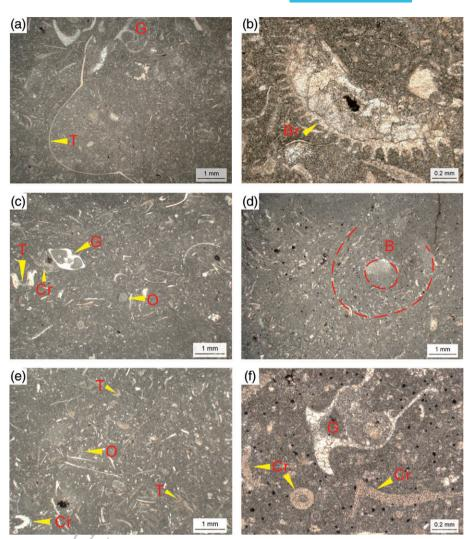


FIGURE 3 Bioclastic wackestones of the Miaopo Formation at Well Yihuang 1 (sampling horizons shown in the Figure 2). (a,b) Sample No. S1. (c,d) Sample No. S2. (e,f) Sample No. S3. Letters inside photos: B, burrow; Br, brachiopod; Cr, crinoid; G, gastropod; O; ostracod; T, trilobite

1983; Z. Q. Zhou et al., 2016; Z. Q. Zhou, Zhou, & Yuan, 2005). The Linhsiang Formation is 17.75 m thick in the well (depth: 39.42–63.53 m). Its lower part is mainly of greyish brown nodular limestones intercalated with thin-bedded limestones, and the middle and upper part are grey in color and rich in nodular limestones (Figure 4). Trilobites, cephalopods, and crinoid bioclasts are in the drill cores. Bioclastic wackestones occur from the lower formation, mudstones become dominant upward (Figure 2). Taphonomically, fine and moderately-sorted fragments of trilobites, gastropods, ostracods, crinoids, cephalopods, brachiopods, *Halysis* (calcareous algae), and small burrows are quite rare (Figure 6). Compared to the Pagoda Formation below, more frequent occurrence of mudstones with little bioclastic debris are typical in the Linhsiang Formation; gastropods essentially decline from the upper Linhsiang Formation indicating an initial episode excluding inhabitation of benthic fauna.

3.4 | Wufeng Formation

Condensed, stagnant and dysoxic sedimentation of the graptolitic
black shales of the Wufeng Formation was common in the outer-shelf
belt of the Yangtze epicontinental sea unfavorable for carbonate
deposition (X. Chen et al., 1999, 2004; X. Chen, Xiao, & Chen, 1987).
Wilde and Berry (1984) suggested that a stagnant ocean implies
strong density stratification and dysoxic marine floor; such a

hypothesis was further available for the oceanographic pattern of the Yangtze epicontinental sea where dysoxic and increasing salinity of the deeper water largely excluded inhabitations of benthic fauna dur-ing this time-interval (Cheng & Wang, 1991). The formation is subdi-vided into the Dicellograptus complanatus, Dicellograptus complexus, Tangyagraptus typicus-Paraorthograptus pacificus, Diceratograptus mirus, and Normalograptus extraordinarius graptolitic biozones in ascending order with time-interval from late Katian to early Hirnantian in age (X. Chen et al., 1995, 2000, 2006; X. Chen, Rong, & Zhou, 2003; Mu, 1954; Mu et al., 1993; X. F. Wang et al., 1983). The Wufeng Formation is 6.36 m thick (depth: 39.42-45.78 m) in the Well Yihuang 1 core and almost completely dominated by graptolitic black shales intercalated with two limestone lenses and several sandy grains and K-bentonite beds. Sparse trilobites and brachiopods are found in the upper part. Sandy-grained quartz lenses are recognized in graptoli-tic black shales of the Wufeng Formation (Figure 7a). Ran et al. (2015) suggested that ball-like grains in the Wufeng Formation are radiolar-ians. However, no basic radiolarian morphology is recognized from these grains, instead they are poorly-sorted but well-rounded quartz grains. A packstone lens comprising fine-grained and highly broken bioclastic debris of crinoids, sponge spicules and brachiopods, with fine sand-size quartz, occurs interbedded with the graptolitic black shales from the middle of the formation (Figure 7b). The black shale of

6 of 12 WILEY Island Arc



FIGURE 4 Nodular limestones of the Pagoda and Linhsiang Formations partly shown from cores of the Well Yihuang 1. Fm., formation

the Wufeng Formation was deposited in a dysoxic, stagnant and semiclosed environment (X. Chen, 1984; X. Chen et al., 1987; X. Chen & Qiu, 1986; Y. Liu et al., 2016; Mu et al., 1981; Rong & Chen, 1987; Yan, Chen, Wang, & Wang, 2012), and occurs in most parts of the Yangtze epicontinental sea (X. Chen et al., 2004). Coarse quartz and bioclastic debris within the lenses shown in the Figure 7 are likely of distal origin, derived by gravity flows and finally deposited in deep stagnant and dysoxic marine floor occasionally.

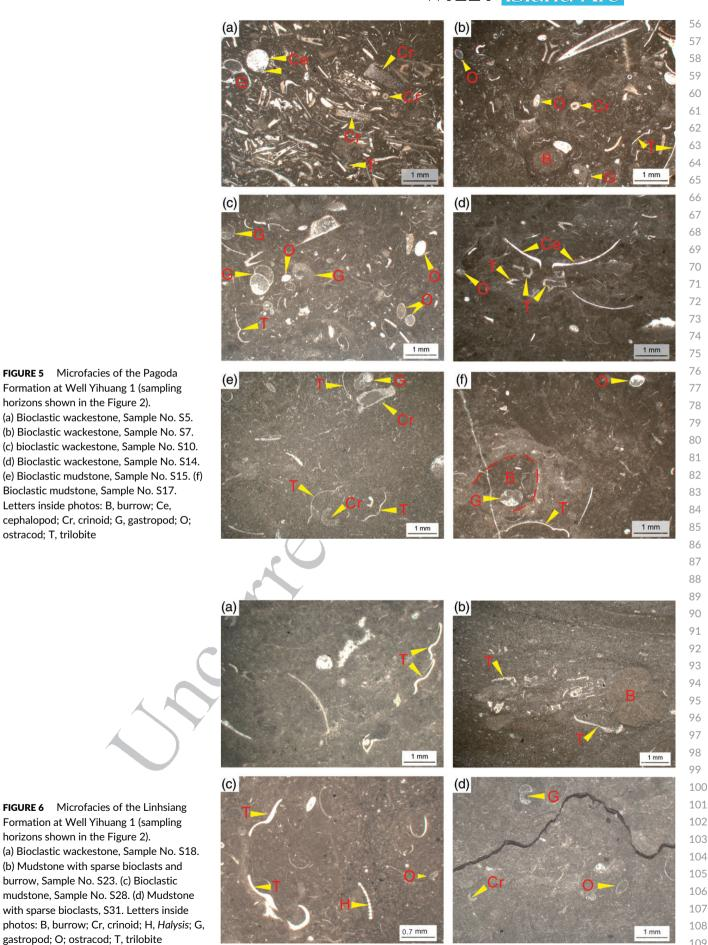
3.5 **Kuanyinchiao Formation**

The Kuanyinchiao Formation, Hirnantian of the uppermost Ordovician in age, yields typical Hirnantia Fauna consisting of brachiopods and tri-lobites, matching the glacial peak of the Gondwana Continent (X. Chen, 1984; Rong, 1984; Rong & Harper, 1988; T. G. Zhang, Shen, Zhan, Shen, & Chen, 2009). Some outcrops of this unit in the Yichang District were described as yellow claystones since the carbonate rocks are intensively weathered (X. Chen et al., 2000; Mu & Rong, 1983; Zeng et al., 1987). The Kuanyinchiao Formation sections in Yichang area are generally rich in shelly Hirnantia Fauna fossils accumulated

under a shallow but cool water environment (X. Chen et al., 2004, 2006; Fan et al., 2013; Gorjan, Kaiho, Fike, & Chen, 2012; J. B. Liu, Rong, & Chen, 2001; Rong, 1984; Rong & Chen, 1987; Rong et al., 2002; L. N. Zhang, Fan, & Chen, 2016)). The Kuanyinchiao Formation is 0.16 m thick (depth: 39.26-39.42 m) in the Well Yihuang 1 core dominantly composed of secondary recrystallized dolomites inserted by three calcareous marlstones with thin lamina but few in coarse bioclastics and not ideal for investigation of biotic structure (Figure 8).

The outcrop of the Kuanyinchiao Formation near the well is covered by modern construction nowadays. Wangjiawan, about 24 km north of the Well Yihuang 1, is a small village and well-known for the GSSP of the Hirnantian. We sampled fresh limestone of the Kuanyinchiao Formation from the Wangjiawan riverside section nearby the GSSP (location marked in Figure 1) for additional lithological description in the present paper. Development of the Hirnantia Fauna of the Kuanyinchiao Formation from the section does not exactly coincide with the biostratigraphic boundary of the Hirnantian, where the latter is defined by the FAD of the N. extraordinarius Biozone from the black shales of the Wufeng Formation.





ostracod; T, trilobite

8 of 12 | WILEY Island Arc

Color Eigure - Print and Online

Color-Figure -oPrint, and, Online

(a)




FIGURE 7 Microfacies of the Wufeng Formation at Well Yihuang 1. (a) Quartz grain lens in black shale, Wufeng Formation, S42. (b) Bioclastic packstone, Wufeng Formation, S49. Letters inside photos: Br, brachiopod; Cr, crinoid; Ss, sponge spicule

The Kuanyinchiao Formation at the Wangjiawan riverside esp section is 0.27 m thick. Biotic elements in packstones are rich in brachiopod fragments, typical benthic *Hirnantia* Fauna. Some burrows are indicators of benthic fauna actives (Figure 9a). Shelly components also include rich crinoid fragments, which are not reported in the literature (Figure 9b). Microfacies herein show that the oxygenated marine floor

4 | DISCUSSION

50 Microfacies profiles of the bioclastic components in the present paper 51 show higher biodiversity of fossils in the units. Some small-sized ben-52 thic biota of crinoids, gastropods, burrowing organisms, and rare *Haly-*53 *sis* (calcareous algae) of the Late Ordovician were present on the 54 marine floor, though their taxonomic details are poorly known. Biodi-55 versity change in the Upper Ordovician, concerning biotic events

was suitable for a well-developed metazoan fauna.

FIGURE 8 Microfacies of the Kuanyinchiao Formation at Well Yihuang 1. (a) Polished slab of the core with sampling horizon of the photo (b) and (c). (b) dolomite. (c) Calcareous marlstone

especially Hirnantian mass extinction episodes in the study area, was mostly documented from macro- and microfossils which are important for systematic paleontology. Nautiloid depth zonation (J. Chen, 1988), trilobite assemblages (Z. Q. Zhou et al., 2005; Z. Q. Zhou et al., 2016; Z. Y. Zhou, Zhou, Yuan, & Zhou, 2000) and brachiopod fauna (*Foliomena*) (Y. Liang, Zhan, & Jin, 2014; Rong et al., 1999; Rong & Zhan, 1995, 1996; Zhan & Jin, 2005; Zhan, Wang, & Wu, 2010) recognized from limestones of the Miaopo, Pagoda, and Linhsiang Formations are paleoecological evidence of marine depth below storm wave-base.

Ordovician seas were mainly of gentle latitudinal and vertical gra-dients, sluggish oligotrophic conditions thus weak in ocean circulation (Martin, 1995, 1996). The gentle vertical gradients and sluggish marine-floor circulation in Martin's oceanographic model are consis-tent with the present lithofacies from the Sandbian to lower Hirnan-tian (from the Miaopo Formation to the top of the Wufeng Formation) from a calm and less biotic production of the marine floor in the outer-shelf of the Yangtze epicontinental sea. Small-sized and

YU FT AL.

Color Figure - Print and Online

9

10

11

-WILEY Island Arc 9 of 12

62

63

64

65

66

67




FIGURE 9 Microfacies of the Kuanyinchiao Formation at Wangjiawan riverside section. (a) Branch-shaped burrow filled by quartz grains within bioclastic mudstone. (b) Wackestone with coarse crinoid (Cr) and brachiopod (Br) fragments

12 strongly broken fragments of benthic elements of trilobites, cephalo-13 pods, gastropods, ostracods, crinoids, and rare brachiopods and 14 bivalve indicate the oxygenation of sea bottom; nevertheless they are 15 altogether low in abundance in wackestones and mudstones. Lack of 16 intraclasts indicates that there was no early lithification or no subma-17 rine erosion. Thus, both matrix-supported lithoficies and grain compo-18 nent represent a low rate of carbonate production. In the Late 19 Ordovician time, typical warm-water taxa with potential for reef-20 building such as calcareous algae, bryozoa, corals and stromatoporoids 21 occurred only in the near shoal belt of the South China Block (Y. Li, 22 Kershaw, & Mu, 2004), matching the green house episode of the Boda 23 Event (Boucot, Rong, Chen, & Scotese, 2003) but few recognized from 24 the Yihuang 1 well further indicating a deeper outer-shelf belt unfa-25 vorable for reef-building. Oligotrophic conditions (Martin, 1995, 1996) 26 possibly existed in the outer-shelf setting where there was less input 27 of terrigenous debris. A dysoxic marine floor can be the reason for 28 well-preserved graptolites in black shales of the Wufeng Formation. 29 Thus poor ocean circulation was likely maintained until the early Hir-30 nantian on the Yangzte epicontinental sea. Berry and Wilde (1978) 31 and Wilde (1991) suggested that a cooling event promoting ocean cir-32 culation of the Late Ordovician had already happened before the latest Ordovician glaciation. However, no dramatic change is shown in 34 lithological sequences of Well Yihuang 1, so if there was active ocean 35 circulation elsewhere, this did not interrupt poor deep water circula-36 tion during the depositional interval of the Wufeng Formation. 37

The total thickness of the Upper Ordovician in the Well Yihuang 1 is less than 40 m suggesting that the depositional rate of both shales 39 and limestones was guite low and thus did not cause shallowing of 40 the sea floor during this time. The global sea-level change pattern 41 (Hag & Schutter, 2008) shows an overall transgression and then 42 regression during the Late Ordovician from Sandbian to Katian. How-43 ever, subsidence of the basement in the outer-shelf belt of the Yang-44 tze epicontinental sea played a more significant role in creating 45 deeper and low energy marine sediments dominated by lime mud. The 46 47 oxygenated character of limestones of the upper Kuniutan Formation (uppermost Middle Ordovician) of Well Yihuang 1 implies an oxygen-48 ated and cool marine-floor depth below major wave-base (Yu, Li, & 49 Mao, 2016). Compared to the Kuniutan Formation, Upper Ordovician 50 51 limestones show a tendency of increasing lime mud and decreasing of 52 bioclastic content. Less bioclastic components from the upper Linh-53 siang Formation possibly suggest a gradual transition towards a 54 weaker hydrodynamic even stagnated and anoxic marine basin 55 towards the dysoxic Wufeng Formation.

Shelly bioclastics wackestones and sandy grain beds interbedded with the black graptolitic shales of the Wufeng Formation suggest the 69 existence of narrow shallow submarine highs for inhabitation of shelly 70 fauna and intermittent water flow while most parts of the sea floor 71 are dominated by a dysoxic environment (X. Chen et al., 1987, 1999, 72 2004). The Kwangsian Orogeny and expansion of the other land-73 masses played key roles in controlling distribution of land and sea. 74 Former deep marine regions of the Jiangnan Slope and Zhujiang Basin 75 from the Cambrian to early Late Ordovician were gradually shallowing 76 upwards, with rapid deposition of coarser terrigenous clasts due to 77 the active tectonic setting (X. Chen et al., 2012, 2014; Rong et al., 78 2003). However, coarser terrigenous clastics weathered from expand-79 ing lands did not immediately notably effect the condensed nature of 80 sediment deposition in outer-shelf settings; marine-water maintained 81 high clarity in the Late Ordovician, the evidence for which is in the 82 abundant faunas. Lands surrounding the Yangtze epicontinental sea 83 were important information of a semi-enclosed anoxic basin low in 84 carbonate deposition, which excluded benthic biota during the grapto-85 litic black shale episode of the Wufeng Formation in advance the peak 86 of the Hirnantian glaciation. Regional narrow shallow submarine highs 87 for inhabitation of shelly fauna existed closed to the Cathaysian Land 88 (L. N. Zhang, Fan, Chen, & Wu, 2014), leading to input of bioclastics 89 and quartz grains into the area where black shales had previously formed. Depositional rates increased later, in the late Aeronian (Llandovery of Silurian) Yangtze Uplift (X. Chen et al., 1996; Rong et al., 2003).

| CONCLUSIONS 5

- 1. Lithological data through the Late Ordovician, from the Well 98 Yihuang 1 and additional information from the Kuanyinchiao For-99 mation at the Wangjiawan riverside section, are used to recon-100 struct the Late Ordovician seafloor scenario in the outer-shelf 101 belt of the Yangtze epicontinental sea, and prominent close rela-102 tionship between biotic profiles and environments. 103
- 2. A low-latitude, deep basin is consistent with sparse benthic biota 104 and calcareous mud-dominated sediments, where low energy, 105 cool conditions did not favor reef community development. Con-106 densed sequences of the Miaopo, Pagoda, and Linhsiang Forma-107 tions in core from Well Yihuang 1 are dominated by wackestones 108 and mudstones, and bioclastic material became less common from the upper Linhsiang Formation upwards. 110

95 96

97

Ocean circulation was not as active during this time.

glaciation peaked.

tion even in the Hirnantian cool episode.

3. Formation of the dysoxic and stagnant environment of the

Wufeng Formation was related to the gradual expansion of the

Kwangsian Orogeny in aspects of the land-sea configuration.

4. Subsidence of the basement herein is interpreted as a component

in the upward deepening and development of the dysoxic sea-

floor. Ocean circulation increased into the middle Hirnantian epi-

development of the Hirnantia Fauna of the Kuanvinchiao Forma-

We thank colleagues Zhang Yuandong, Fan Juanxuan and Sun Zon-

gyuan in NIGPAS for fossil diagnosis and discussion of stratigraphy.

This research was supported by the special fund for strategic pilot

technology Chinese Academy of Sciences (type B, Grant

No. XDB10010503, XDB10010102 and XDB10010104) and NNSF

(Grant No. 41372022, 41521061 and 41290260). Constructive com-

ments on the draft by two anonymous reviewers are gratefully

An, T. X. (1982). Conodonts. In C. G. Lai (Ed.), Ordovician of China

An, T. X. (1987). Early Palaeozoic conodonts from South China. Beijing,

Berry, W. B. N., & Wilde, P. (1978). Progressive ventilation of the oceans:

Boucot, A. J., Chen, X., & Scotese, C. R. (1995). Ibexian and post-Iberian

An explanation for the distribution of the Lower Paleozoic black shales.

paleogeography based on climatically sensitive sediments and biogeo-

graphic data. In J. Cooper, M. Droser, & S. Finney (Eds.), Ordovician

odyssey (pp. 291-296). Short Papers for the Seventh International

Ashgill climatically warm event in the Mediterranean region. Lethaia,

Boucot, A. J., Rong, J. Y., Chen, X., & Scotese, C. R. (2003). Pre-Hirnantian

Chen, J. Y. (1988). Ordovician changes of sea level. New Mexico Bureau of

Chen, S. B., Zhu, Y. M., Wang, H. Y., Liu, H. L., Wei, W., & Fang, J. H.

Chen, X. (1984). Influence of the Late Ordovician glaciation on basin con-

Chen, X., Bergstrom, S. M., Zhang, Y. D., Goldman, D., & Chen, Q. (2011).

Chen, X., Fan, J. X., Chen, Q., Tang, L., & Hou, X. D. (2014). Toward a step-

Chen, X., & Mitchell, C. E. (1996). Stratigraphic evidence on Taconican and

Chen, X., & Qiu, J. Y. (1986). Ordovician palaeoenvironmental reconstruc-

tion of Yichang area, W. Hubei. Journal of Stratigraphy, 10(1), 1-17

Guangxian Orogeny. Journal of Stratigraphy, 20(4), 305-313.

Upper Ordovician (Sandbian-Katian) graptolite and conodont zonation

in the Yangtze region, China. Earth and Environmental Science Transac-

wise Kwangsian Orogeny. Science China Earth Sciences, 57(3),

figuration of the Yangtze Platform in China. Lethaia, 17(1), 51-59.

(2011). Shale gas reservoir characterisation: A typical case in the south-

(pp. 213-222, 297). Beijing, China: Geological Publishing House

Shenyang Yu D http://orcid.org/0000-0001-8954-5565

China: Beijing University Press (in Chinese).

American Journal of Science, 278, 257-275.

Symposium on the Ordovician System.

Mines & Mineral Resources Memoir, 44, 387-404.

ern Sichuan Basin of China. Energy, 36(11), 6609-6616.

tions of the Royal Society of Edinburgh, 101, 111–134.

(in Chinese with English abstract).

Sea-level fall promoted

1

2

3

4

5

6

7

8

9

10

11

12

13

14

15

16

17

18

19

20

21

22

23

24

25

26

27

28

29

30

31

32

34

35

36

37

<u>ę</u>р

39

40

41

42

43

44

45

46

47

48

49

50

51

52

53

54

55

acknowledged.

REFERENCES

(in Chinese).

36.119-132.

379-387.

ORCID

sode when

ACKNOWLEDGEMENTS

- Chen, X., & Rong, J. Y. (1992). Ordovician plate tectonics of China and its neighbouring regions. In B. Webby & J. Laurie (Eds.), Global perspectives on Ordovician geology (pp. 277–291). Balkema Rotterda.
- Chen, X., Rong, J. Y., Fan, J. X., Zhan, R. B., Mitchell, C. E., Harper, D. A., ... Wang, X. F. (2006). The Global Boundary Stratotype Section and Point (GSSP) for the base of the Hirnantian stage (the uppermost of the Ordovician system). Episodes, 29(3), 183-196.
- Chen, X., Rong, J. Y., Li, Y., & Boucot, A. J. (2004). Facies patterns and geography of the Yangtze region, South China, through the Ordovician and Silurian transition. Palaeogeography, Palaeoclimatology, Palaeoecology, 204, 353-372.
- Chen, X., Rong, J. Y., Mitchell, C. E., Harper, D. A., Fan, J. X., Zhan, R. B., ... Wang, Y. (2000). Late Ordovician to earliest Silurian graptolite and brachiopod biozonation from the Yangtze region, South China, with a global correlation. Geological Magazine, 137(06), 623-650.
- Chen, X., Rong, J. Y., Mitchell, C. E., Harper, D. A., Fan, J. X., Zhang, Y. D., ... Wang, Y. (1999). Stratigraphy of the Hirnantian substage from Wangjiawan, Yichang, W. Hubei and Honghuayuan, Tongzi, N. Guizhou, China. Acta Universitatis Carolinae. Geologica, 233-236.
- Chen, X., Rong, J. Y., Wang, X. F., Wang, Z. H., Zhang, Y. D., Zhan, R. B., ... Deng, Z. Q. (1995). Correlation of the Ordovician rocks of China: Charts and explanatory notes. International Union of Geological Sciences, 31.1-104 73
- Chen, X., Rong, J. Y., & Zhou, Z. Y. (2003). Ordovician biostratigraphy of China. In W. T. Zhang, P. J. Chen, & A. R. Palmer (Eds.), Biostratigraphy of China (pp. 121-171). Beijing, China: Science Press.
- Chen, X., Xiao, C. X., & Chen, Z. H. (1987). Wufengian (Ashgillian) graptolite faunal differentation and anoxic environment in South China. Acta Palaeontologica Sinica, 26(3), 326-339 (in Chinese with English abstract).
- Chen, X., Zhang, Y. D., Fan, J. X., Tang, L., & Sun, H. Q. (2012). Onset of the Kwangsian Orogeny as evidenced by biofacies and lithofacies. Science China Earth Sciences, 55(10), 1592-1600.
- Chen, X., Zhou, Z. Y., & Fan, J. X. (2010). Ordovician paleogeography and tectonics of the major paleoplates of China. Geological Society of America Special Papers, 466, 85-104.
- Cheng, H. J., & Wang, Y. Z. (1991). A discussion on the genesis of the Wufeng desalinated sea in the Upper Yangtze. Journal of Stratigraphy, 15(2), 109-114 (in Chinese with English abstract).
- Cohen, K. M., Finney, S. C., Gibbard, P. L., & Fan, J. X. (2013). The ICS International Chronostratigraphic Chart. Episodes, 36(3), 199-204.
- Copper, P. (2002). Silurian and Devonian reefs: 80 million years of global greenhouse between two ice ages. SEPM Special Publication, 72, 181-238.
- Ding, L. S., Chen, M. J., Zhang, J. H., Cao, H. H., & Bao, D. X. (1993). Cam-90 brian to Ordovician conodonts. In C. Y. Wang (Ed.), Conodonts of the Lower Yangtze Valley-An index to biostratigraphy and organic maturity 92 (pp. 155-214). Beijing, China: Science Press (in Chinese).
- Dunham, R. J. (1962). Classification of carbonate rocks according to depositional texture. In W. E. Ham (Ed.), Classification of carbonate rocks. 94 American Association of Carbonate Petrologists Memoir 95 1 (pp. 108-122).
- 96 Fan, J. X., Chen, Q., Melchin, M. J., Sheets, H. D., Chen, Z. Y., Zhang, L. N., & Hou, X. D. (2013). Quantitative stratigraphy of the 97 Wufeng and Lungmachi black shales and graptolite evolution during 98 and after the Late Ordovician mass extinction. Palaeogeography, 99 Palaeoclimatology, Palaeoecology, 389, 96–114.
- Fan, J. X., Melchin, M. J., Chen, X., Wang, Y., Zhang, Y. D., Chen, Q., ... 100 Chen, F. (2011). Biostratigraphy and geography of the Ordovician-Silurian Lungmachi black shales in South China. Science 102 China Earth Sciences, 54(12), 1854-1863.
- 103 Fan, J. X., Peng, P. A., & Melchin, M. (2009). Carbon isotopes and event stratigraphy near the Ordovician-Silurian boundary, Yichang, South 104 China. Palaeogeography, Palaeoclimatology, Palaeoecology, 276. 105 160-169.
- 106 Feng, H. Z., Yu, J. H., Fang, Y. T., & Bian, L. Z. (1993). Analysis of paleosalinity during the Wufeng age in upper Yangtze Sea. Journal of Stratigra-107 phy, 17(3), 179-185 (in Chinese with English abstract). 108

Flügel, E. (2004). Microfacies of carbonate rocks. Berlin, Germany: Springer.

109 Gorjan, P., Kaiho, K., Fike, D. A., & Chen, X. (2012). Carbon-and sulfur-isotope geochemistry of the Hirnantian (Late Ordovician) 110

59 60 61

56

57

013 58

62

63 64

65

66 67

Q14 68

69 70 71

72



75

76 77

78 79

80

81 82

83

84 85 86

88 89

87

- 93
 - 015

- 101

-WILEY Island Arc | 11 of 12

1 Wangjiawan (Riverside) section, South China: Global correlation and environmental event interpretation. Palaeogeography, Palaeoclimatol-2 ogy, Palaeoecology, 337, 14-22.

- 3 Hag, B. U., & Schutter, S. R. (2008). A chronology of Paleozoic sea-level 4 changes. Science, 322(5898), 64-68.
- 5 Harper, D. A. T., Hammarlund, E. U., & Rasmussen, C. M. Ø. (2013). End Ordovician extinctions: A coincidence of causes. Gondwana Research, 6 25(4), 1294-1307.
- Jablonski, D. (1991). Extinctions: A paleontological perspective. Science, 8 253(5021), 754-756.
- Lee, J. S., & Chao, Y. T. (1924). Geology of the three Gorge District of the 9 Yangtze (from Yichang to Tzekuei) with special reference to the devel-10 opment of the gorges. Bulletin of the Geological Society of China, 3(3-4), 11 351-392
- Li, J., Thomas, S., & Yan, K. (2014). The Ordovician acritarch genus Rhopa-12 liophora: Biostratigraphy, palaeobiogeography and palaeoecology. 13 Review of Palaeobotany and Palynology, 208, 1–24.
- 14 Li, Y., & Kershaw, S. (2003). Reef reconstruction after extinction events of 15 the latest Ordovician in the Yangtze Platform, South China. Facies, 48(1), 269-284. 16
- Li, Y., Kershaw, S., & Mu, X. N. (2004). Ordovician reef systems and set-17 tings in South China before the Late Ordovician mass extinction. 18 Palaeogeography, Palaeoclimatology, Palaeoecology, 205, 235-254.
- 19 Liang, C., Jiang, Z. X., Cao, Y. C., Wu, M. H., Guo, L., & Zhang, C. M. (2016). Deep-water depositional mechanisms and significance for unconven-20 tional hydrocarbon exploration: A case study from the lower Silurian 21 Longmaxi shale in the southeastern Sichuan Basin. AAPG Bulletin, 22 100(5), 773-794.
- Liang, Y., Zhan, R. B., & Jin, J. S. (2014). The oldest known occurrence of 23 the Foliomena fauna in the uppermost Darriwilian (Middle Ordovician) 24 of South China. Lethaia, 47(3), 432-436.
- 25 Liu, J. B., Rong, J. Y., & Chen, X. (2001). How the Gondwana glaciation 26 induced the deposition of Hirnantian carbonates (latest Ordovician) in South China. Gondwana Research, 4(4), 688-689. 27
- Liu, S. G. (2013). Characteristics of the shale gas reservoir rocks in the 28 Lower Silurian Longmaxi Formation, East Sichuan Basin, China. Energy 29 Exploration & Exploitation, 31(2), 187-219.
- 30 Liu, Y., Li, C., Algeo, T. J., Fan, J. X., & Peng, P. A. (2016). Global and regional controls on marine redox changes across the 31 Ordovician-Silurian boundary in South China. Palaeogeography, Palaeo-32 climatology, Palaeoecology, 463, 180–191.
- Martin, R. E. (1995). Cyclic and secular variation in microfossil biomineralization clues to the biogeochemical evolution of Phanerozoic oceans. 34 Global and Planetary Change, 11, 1–23. 35
- Martin, R. E. (1996). Secular increase in nutrient levels through the Phaner-36 ozoic implications for productivity biomass and diversity of the marine 37 biosphere. PALAIOS, 11(3), 209-219.
- Melchin, M. J., Mitchell, C. E., Holmden, C., & Storch, P. (2013). Environ-38 mental changes in the Late Ordovician-early Silurian: Review and new 39 insights from black shales and nitrogen isotopes. Geological Society of 40 America Bulletin, 125(11-12), 1635-1670.
- Mu, E. Z. (1954). On the Wufeng shale. Acta Palaeontologica Sinica, 2(2), 41 153-170 (in Chinese). 42
- Mu, E. Z., Li, J. J., Ge, M. Y., Chen, X., Lin, Y. K., & Ni, Y. N. (1993). Upper 43 Ordovician graptolites of central China. Palaeontologia Sinica (Series B), 44 29, 1-393 (in Chinese).
- Mu, E. Z., Li, J. J., Ge, M. Y., Chen, X., Ni, Y. N., & Lin, Y. K. (1981). Late 45 Ordovician palaeogeographic map of central China and its explana-46 tions. Journal of Stratigraphy, 5(3), 165-170 (in Chinese).
- 47 Mu, E. Z., & Rong, J. Y. (1983). On the international Ordovician and Silurian boundary. Journal of Stratigraphy, 7(2), 81-91 (in Chinese). 48
- Mu, E. Z., Zhu, Z. L., Lin, Y. K., & Wu, H. J. (1984). The Ordovician-Silurian 49 boundary sections of Yichang area, western Hubei. In Nanjing Institute 50 of Geology and Palaeontology, Chinese Academy of Sciences (Ed.),
- 51 Stratigraphy and palaeontology of systemic boundaries in China Ordovician-Silurian boundary (pp. 15-41). Hefei, China: Anhui Science 52 and Technology Press. 53
- Munnecke, A., Zhang, Y. D., Liu, X., & Cheng, J. F. (2011). Stable carbon 54 isotope stratigraphy in the Ordovician of South China. Palaeogeogra-55 phy, Palaeoclimatology, Palaeoecology, 307, 17-43.

- Ran, B., Liu, S. G., Jansa, L., Sun, W., Yang, D., Ye, Y. H., ... Zhang, C. J. 56 (2015). Origin of the Upper Ordovician-lower Silurian cherts of the 57 Yangtze block, South China, and their palaeogeographic significance. 58 Journal of Asian Earth Sciences, 108, 1–17.
- 59 Rong, J. Y. (1984). Brachiopods of latest Ordovician in the Yichang District, western Hubei, Central China. In Nanjing Institute of Geology and 60 Palaeontology, Chinese Academy of Sciences (Ed.), Stratigraphy and 61 palaeontology of systemic boundaries in China, Ordovician-Silurian bound-62 ary (pp. 111–176). Hefei, China: Anhui Science and Technology Press.
- Rong, J. Y., & Chen, X. (1987). Faunal differentiation, biofacies and lithofacies pattern of Late Ordovician (Ashgillian) in South China. Acta Palaeontologica Sinica, 26(5), 507-535 (in Chinese with English abstract).
- Rong, J. Y., Chen, X., & Harper, D. A. (2002). The latest Ordovician Hirnantia Fauna (brachiopoda) in time and space. Lethaia, 35(3), 231–249.
- Rong, J. Y., Chen, X., Su, Y. Z., Ni, Y. N., Zhan, R. B., Chen, T. E., ... Fan, J. X. (2003). Silurian paleogeography of China. In E. Landing & M. E. Johnson (Eds.), Silurian lands and seas-palaeogeography outside of Laurentia (pp. 243-298). New York, NY: New York State Museum Bulletin.
- Rong, J. Y., & Harper, D. (1988). The Ordovician-Silurian boundary and the Hirnantia fauna. Lethaia, 21(2), 168-168.
- Rong, J. Y., & Zhan, R. B. (1995). On Foliomena fauna (Ordovician brachiopods). Chinese Bulletin of Sciences, 40(10), 928-931 (in Chinese).
- 74 Rong, J. Y., & Zhan, R. B. (1996). Distribution and ecological evolution of 75 the Foliomena fauna (Late Ordovician brachiopods). In H. Z. Wang & X. F. Wang (Eds.), Centennial memorial volume of Prof. Sun Yunzhu: 76 Palaeontology and stratigraphy (pp. 90-97, 91-187). Wuhan, China: 77 China University of Geosciences Press.
- Rong, J. Y., Zhan, R. B., & Harper, D. (1999). The Late Ordovician (Caradoc-Ashgill) Foliomena (brachiopoda) fauna from China: Implication for its origin, ecological evolution and global distribution. PALAIOS, 14(5), 412-431.
- Scotese, C. R., & McKerrow, W. S. (1990). Revised world maps and introduction. Geological Society London Memoirs, 12(1), 1-21.
- Sheehan, P. M. (2001). The Late Ordovician mass extinction. Annual Review of Earth and Planetary Sciences, 29(1), 331–364.
- Song, Y. Y., Yu, S. Y., Zhang, Y. D., Sun, X. W., Muir, L. A., & Liu, P. J. (2017). Reconstruction of a shallow intraplatform depression by microfacies analysis of the Upper Ordovician Miaopo and Datianba formations in the northwestern Yangtze region, China. Palaeoworld, 26(4), 589-601.
- Torsvik, T. H., & Cocks, L. R. M. (2013). Chapter 2: New global palaeogeographical reconstructions for the Early Palaeozoic and their generation. In D. Harper & T. Servais (Eds.), Early Palaeozoic biogeography and palaeogeography (pp. 5-24). London, UK: Geological Society.
- Wang, X. F., Ni, S. Z., & Zhou, T. M. (1980). Comments on the subdivision and correlation of the Ordovician in the eastern Yangtze Gorges. Geological Review, 26(4), 293-299 (in Chinese).
- Wang, X. F., Stouge, S., Erdtmann, B. D., Chen, X. H., Li, Z. H., Wang, C. S., 94 ... Chen, H. M. (2005). A proposed GSSP for the base of the Middle 95 Ordovician series: The Huanghuachang section, Yichang, China. Epi-96 sodes, 28(2), 105-117.
- Wang, X. F., Zeng, Q. L., Zhou, T. M., Ni, S. Z., Xu, G. H., & Li, Z. H. (1983). 97 Biostratigraphy cross the Ordovician-Silurian boundary in the eastern 98 Yangtze Gorges area of Central China. Science in China, 12(3), 99 1123-1132 (in Chinese).
- Wang, Z. H., Bergstrom, S. M., & Lane, H. R. (1996). Conodont provinces 100 and biostratigraphy in Ordovician of China. Acta Palaeontologica Sinica, 101 35(1), 26-59, 133-136.
- 102 Wang, Z. H., Bergstrom, S. M., Ma, X., Song, Y. Y., & Zhang, Y. D. (2015). 103 Ordovician conodonts from the top part of the Kuniutan Formation at the Zhenjin and Jieling sections of Yuan'an, Yichang, Hubei Province 104 and their stratigraphical significance. Acta Micropalaeontologica Sinica, 105 32(3), 233-242.
- Wilde, P. (1991). Oceanography in the Ordovician. In C. R. Barnes & S. H. Williams (Eds.), Advances in Ordovician geology. Geological Survey of Canada Paper, 90(9) (pp. 283-298). 108 Q16
- Yan, D. T., Chen, D. Z., Wang, Q. C., & Wang, J. G. (2010). Large-scale climatic fluctuations in the latest Ordovician on the Yangtze block, South China. Geology, 38(7), 599-602. 110

106 107

63

64

65

66

67

68

69

70

71

72

73

78

79

80

81

82

83

84

85

86

87

88

89

90

91

92

93

- Yan, D. T., Chen, D. Z., Wang, Q. C., & Wang, J. G. (2012). Predominance of stratified anoxic Yangtze Sea interrupted by short-term oxygenation during the Ordo-Silurian transition. *Chemical Geology*, 291, 69–78.
- Yan, D. T., Chen, D. Z., Wang, Q. C., Wang, J. G., & Wang, Z. Z. (2009). Carbon and sulfur isotopic anomalies across the Ordovician-Silurian boundary on the Yangtze Platform, South China. *Palaeogeography*, *Palaeoclimatology*, *Palaeoecology*, 274, 32–39.
- Yang, R., He, S., Wang, X., Hu, Q. H., Hu, D. F., & Yi, J. Z. (2016).
 Paleo-ocean redox environments of the Upper Ordovician Wufeng
 and the first member in lower Silurian Longmaxi formations in the
 Jiaoshiba area, Sichuan Basin. *Canadian Journal of Earth Sciences*, 53(4), 426-440.
- Yu, S. Y., Li, Y., & Mao, Y. Y. (2016). Microfacies of the upper Kuniutan Formation (Middle Ordovician) limestones from Well Yihuang 1, Huanghuachang, Yichang, Hubei, Central China. *Acta Micropalaeontologica Sinica*, 33(4), 452–459 (in Chinese with English abstract).
- Zeng, Q. L., Lai, C. G., Xu, G. H., Ni, S. Z., Zhou, T. M., Xiang, L. W., ...
 Li, Z. H. (1987). Ordovician. In X. F. Wang, S. Z. Ni, Q. L. Zeng,
 G. H. Xu, T. M. Zhou, Z. H. Li, et al. (Eds.), *Biostratigraphy of the Yangtze Gorge Area, II*, Early Paleozoic Volume (pp. 1–641). Beijing, China: Geological Publishing House (in Chinese).
- Zeng, Q. L., Ni, S. Z., Xu, G. H., Zhou, T. M., Wang, X. F., Li, Z. H., ...
 Xiang, L. W. (1983). Subdivision and correlation on the Ordovician in the east Yangtze Gorges, China. Bulletin of the Yichang Institute of Geology and Mineral Resources, Chinese Academy of Geological Science, 6, 1–56 (in Chinese).
- Zhan, R. B., & Jin, J. S. (2005). New data on the *Foliomena* fauna (brachio-poda) from the Upper Ordovician of South China. *Journal of Paleontology*, *79*(4), 670–686.
- Zhan, R. B., Jin, J. S., Liu, J. B., Corcoran, P., Luan, X. C., & Wei, X. (2016).
 Meganodular limestone of the Pagoda Formation: A time-specific carbonate facies in the Upper Ordovician of South China. *Palaeogeography, Palaeoclimatology, Palaeoecology, 448, 349–362.*
- Zhan, R. B., Wang, G. X., & Wu, R. C. (2010). Late Ordovician Foliomena
 fauna (brachiopoda) of South China. Journal of Earth Science, 21(Special issue), 64–69.
- Zhang, L. N., Fan, J. X., & Chen, Q. (2016). Geographic distribution and palaeogeographic reconstruction of the Upper Ordovician Kuanyinchiao bed in South China. *Chinese Science Bulletin*, *61*(16), 2053–2063.

- Zhang, L. N., Fan, J. X., Chen, Q., & Wu, S. Y. (2014). Reconstruction of the mid-Hirnantian palaeotopography in the Upper Yangtze region, South China. *Estonian Journal of Earth Sciences*, 63(4), 329–334.
- Zhang, T. G., Shen, Y. A., Zhan, R. B., Shen, S. Z., & Chen, X. (2009). Large perturbations of the carbon and sulfur cycle associated with the Late Ordovician mass extinction in South China. *Geology*, *37*(4), 299–302.
- Zhang, T. S., Kershaw, S., Wan, Y., & Lan, G. Z. (2000). Geochemical and facies evidence for palaeoenvironmental change during the late Ordovician Hirnantian glaciation in South Sichuan Province, China. *Global and Planetary Change*, 24(2), 133–152.
- Zhang, W. T. (1962). *The Ordovician system of China*. Beijing, China: Science Press (in Chinese).
- Zhou, L., Su, J., Huang, J. H., Yan, J. X., Xie, X. N., Gao, S., ... Tonger. (2011). A new paleoenvironmental index for anoxic events-Mo isotopes in black shales from Upper Yangtze marine sediments. *Science China Earth Sciences*, 54(7), 1024–1033.
- Zhou, Z. Q., Zhou, Z. Y., & Xiang, L. W. (2016). Trilobite fauna from the Ordovician Pagoda Formation of Central and Western Yangtze Block, China. Beijing, China: Geological Publishing House (in Chinese with English summary).
- Zhou, Z. Q., Zhou, Z. Y., & Yuan, W. W. (2005). Late Ordovician trilobite fauna and succession, Yichang, Hubei Province, China. *Acta Geologica Sinica*, 44(3), 327–357 (in Chinese with English abstract).
- Zhou, Z. Y., Zhou, Z. Q., Yuan, W. W., & Zhou, T. M. (2000). Late Ordovician trilobite biofacies and paleogeographical development, western Hubei-Hunan. *Journal of Stratigraphy*, 24(4), 249–263 (in Chinese with English abstract).

How to cite this article: Yu S, Chen Q, Kershaw S, Li Y, Li C. Upper Ordovician continuous lithological succession in outershelf facies, Yangtze Platform, South China: Facies changes and oceanographic reconstruction up to the Late Ordovician Hirnantian glaciation. *Island Arc.* 2018;e12259. <u>https://doi. org/10.1111/iar.12259</u>



Graphical abstract

Upper Ordovician continuous lithological succession in outer-shelf facies, Yangtze Platform, South China: Facies changes and oceanographic reconstruction up to the Late Ordovician Hirnantian glaciation

Shenyang Yu, Qing Chen, Stephen Kershaw, Yue Li, and Chao Li



Late Ordovician sequences from the outer-shelf setting are available for reconstruction of the seafloor scenario in the Yangtze epicontinental sea of the South China Block. Microfacies of the limestones from Sandbian to middle Katian are dominated by wackestones and mudstones illustrating a deeper and calmer seafloor depth below major wave-base. Late Katian graptolitic black shales in the dysoxic basin excluded benthic biota. Such a bio- and lithofacies is related to the embayment pattern configured by tectonic uplifting, ocean circulation was not as active in advance of the Hirnantian glacial event