BRITISH
ECOLOGICAL
SOCIETY

Journal of Ecology doi: 10.1111/1365-2745.12741

A six thousand-year record of climate and land-use change from Mediterranean seagrass mats

Lourdes López-Merino*,¹, Nieves R. Colás-Ruiz¹, María F. Adame², Oscar Serrano³, Antonio Martínez Cortizas^{4,5} and Miguel A. Mateo^{3,5}

¹Institute of Environment, Health and Societies, Brunel University London, Uxbridge UB8 3PH, UK; ²Australian Rivers Institute, Griffith University, 170 Kessels Road, Nathan, QLD 4111, Australia; ³School of Science, Centre for Marine Ecosystems Research, Edith Cowan University, 270 Joondalup Drive, Joondalup, WA 6027, Australia; ⁴Departamento de Edafología y Química Agrícola, Facultad de Biología, Universidad de Santiago de Compostela, Campus Sur, 15782 Santiago de Compostela, Spain; and ⁵Centro de Estudios Avanzados de Blanes, Consejo Superior de Investigaciones Científicas, Acceso a la Cala S. Francesc 14, 17300 Blanes, Spain

Summary

- **1.** The Mediterranean seagrass *Posidonia oceanica* maintains a biodiverse ecosystem and it is a world-wide important carbon sink. It grows for millennia, accumulating organic-rich soils (mats) beneath the meadows. This marine habitat is protected by the European Union; however, it is declining rapidly due to coastal development. Understanding its response to disturbances could inform habitat restoration, but many environmental impacts predate monitoring programs (<50 years).
- **2.** This research explores the palaeoecological potential of *Posidonia* mats to reconstruct six thousand years of environmental change that could have affected *Posidonia* meadows and, in turn, left an imprint on the mats.
- **3.** Palynological, microcharcoal, magnetic susceptibility and glomalin-related soil protein (GRSP) analyses on *Posidonia* mats enabled us to detect climate- and human-induced environmental processes impacting on the seagrass during the Late Holocene.
- **4.** The pollen and microcharcoal records reconstructed anthropogenic disturbances attributed to agriculture. The record of GRSP shows that agrarian activities affected continental soil quality. Changes in magnetic susceptibility reveal that enhanced soil erosion was caused by both climate (major flooding events in the NW Mediterranean) and humans (cultivation) which impacted on the *Posidonia* mat. Finally, increased human impact is linked to eutrophication of coastal waters since Roman-Medieval times.
- **5.** Synthesis. This study shows that climate and land-use changes in the western Mediterranean resulted in enhanced loadings of terrigenous material to the coastal zone since the Late Holocene, likely disturbing the *Posidonia* meadows and their mat carbon accumulation dynamics. Under the current global change scenario in which CO₂ emissions are projected to increase, restoring carbon sinks is a priority. Seagrass habitat restoration should consider not only the coastal perturbations, but also the continental ones at a catchment scale to preserve the socio-economic ecosystem services provided by seagrasses.

Key-words: ecosystem services, glomalin-related soil protein, magnetic susceptibility, microcharcoal, palaeoecology and land-use history, palynology, *Posidonia oceanica*, soil erosion

Introduction

Seagrass meadows maintain high levels of biodiversity and they are among the world's most important carbon sinks (Duarte, Middelburg & Caraco 2005), but they are also experiencing a world-wide decline becoming one of the most threatened ecosystems. Seagrass losses have been estimated at 29% of their global extent since 1880 with an average net decline in area of 7% annually since 1990 (Waycott *et al.* 2009). As a result of the loss of seagrass meadows, emissions of carbon dioxide (CO₂) have been estimated to have increased by up to 25% compared to land deforestation (Fourqurean *et al.* 2012). Thus, understanding the anthropogenic disturbances affecting seagrass ecosystem's dynamics is critical to prevent their decline and to implement conservation

*Correspondence author. E-mails: lourdes.lopez-merino@brunel.ac.uk, lolome@hotmail.es

© 2017 The Authors. *Journal of Ecology* published by John Wiley & Sons Ltd on behalf of British Ecological Society
This is an open access article under the terms of the Creative Commons Attribution-NonCommercial License, which permits use, distribution and reproduction in any medium, provided the original work is properly cited and is not used for commercial purposes.

strategies to maintain their carbon sequestration capacity (Greiner et al. 2013; Marbà et al. 2015).

Posidonia oceanica (L.) Delile is a seagrass species endemic to the Mediterranean Sea, ranking among the slowest growing and longest-lived plants (Arnaud-Haond et al. 2012). This species plays a major role as a carbon sink, in water oxygenation and biomass production, as well as providing a breeding habitat for marine animals, and consolidating coastal sediments (Pergent et al. 2012). Posidonia oceanica meadows are a priority conservation habitat by the Habitat Directive of the European Union. However, the meadows are declining rapidly at an estimated rate of 5% annually due to human pressure on coastal areas, causing biodiversity loss with major natural and economic consequences (Marbà, Díaz-Almela & Duarte 2014). The concern is that while P. oceanica meadows have thrived for million years, their current rate of decline suggests they may no longer be able to adapt to the unprecedented rate of global change (Marbà & Duarte 2010). Research on the long-term dynamics of seagrass ecosystems in response to environmental threats is in its infancy, but it could provide a unique opportunity and a powerful tool to understand natural cycles and trends, reconstruct baselines, resilience and thresholds, and predict future responses to anthropogenic disturbances (Willis et al. 2007). This type of long-term ecological research could inform conservation strategies for maintaining seagrasses resilience (Serrano et al. 2016a).

Species of the genus Posidonia create mats which can be thousands of years old which form suitable sedimentary archives for a palaeoecological study (Mateo et al. 1997; Serrano et al. 2012). The study of trace metals in a ~4500 years old P. oceanica mat sediment core from the Portlligat Bay (NW Mediterranean Sea) revealed that metal fluxes peaked during Greek and Roman times, as well as more recently - a trend that concurs with other Iberian records (Serrano et al. 2011, 2013). The palynological study of the topmost part of the same core reconstructed the last twelve centuries of landscape change and showed land-use changes, the timing of which closely matches with other NE Iberian records (López-Sáez et al. 2009). López-Merino et al. (2015) compared the reconstructed land-use changes with the record of glomalinrelated soil protein (GRSP), suggesting that the GRSP accumulated in the anoxic conditions of Posidonia mats can be used to unravel long-term trends in continental soil quality. A study of Posidonia australis Hook.f. mats from Oyster Harbour (SW Australia) reconstructed centennial metal fluxes (Serrano et al. 2016b) and provided information about the trajectories of estuarine ecosystems and associated regime shifts due to anthropogenic pressures since the European settlement in Australia (Serrano et al. 2016a). These studies demonstrate that the palaeoenvironmental information contained in Posidonia mats can be used to understand, predict and manage coastal ecosystems more comprehensively.

Therefore, the overarching goal of this research is to further evaluate the long-term ecological potential of *Posidonia* with the specific aim of identifying environmental stressors (climate- and/or human-induced) that have been archived in, and

could have impacted on, the mat of *Posidonia*. Six millennia of environmental change have been reconstructed using a multi-proxy approach (palynological, microcharcoal, GRSP and magnetic susceptibility analyses) on *P. oceanica* mat cores from Portlligat Bay (Western Mediterranean).

Materials and methods

SETTING AND CORING

Portlligat Bay (42°17′ 32" N; 3°17′ 28" E) is a small (0·14 km²) and shallow (<10 m deep) inlet located in Cape Creus (NE Spain, western Mediterranean; Fig. 1). The area has a Mediterranean climate, with mild winters and warm, dry summers. The annual precipitation ranges between 500 and 800 mm and mainly falls from October to December (Franquesa i Codinach 1995). The current landscape has been influenced by a long history of human activities, mostly related to farming (Franquesa i Codinach 1995). However, traditional dry-land farming and fisheries have recently been replaced by tourism, resulting in the abandonment of terraced vineyards (Vitis vinifera L.) and pasturelands. Currently, Mediterranean shrubland dominates the landscape and mainly comprises Cistus monspeliensis L., Cistus albidus L., Lavandula stoechas L., Calicotome spinosa (L.) Link, Ulex parviflorus Pourr, Pistacia lentiscus L., Juniperus oxycedrus L., Arbutus unedo L., Quercus coccifera L. and Erica arborea L. Forest cover is sparse: some small areas are covered by cork trees (Quercus suber L.) and pines (Pinus halepensis Miller, Pinus pinea L.), while Quercus ilex L. and Quercus pubescens Willd. occur in sheltered areas. In riparian areas, Ulmus minor Mill., Fraxinus angustifolia Vahl, Alnus glutinosa (L.) Gaertn., Corylus avellana L. and Salix sp. can be found (Franquesa i Codinach 1995).

The bay receives freshwater from a temporary stream that flows from its NE shore. *Posidonia oceanica* meadows cover about 68% of the bottom of the bay. A 498-cm long mat sediment core ('core 2006') was sampled in the central part of the bay (Fig. 1) in 2006, at a water depth of 3 m. The core was taken using a petrol drill and breaker (Combi Cobra, Atlas Copco) operated with a crane from a 10-m boat (see details in Serrano *et al.* 2012). The length of the core barrel inserted into the sedimentary deposit and the length of retrieved seagrass mat were recorded in order to correct the core lengths for compression effects and all variables studied here are referenced to the corrected, uncompressed depths. This new sediment core ('core 2006') is close to the already studied 'core 2000' (Fig. 1; López-Sáez *et al.* 2009; Mateo, Renom & Michener 2010; Serrano *et al.* 2011, 2012, 2013; López-Merino *et al.* 2015).

RADIOCARBON DATING AND AGE-DEPTH MODEL OF 'CORE 2006'

Thirteen samples from the 498-cm long *P. oceanica* mat core were radiocarbon dated by AMS at three different laboratories (NOSAMS Facility-Woods Hole, USA; Direct AMS-Radiocarbon Business Unit, Accium Biosciences, USA; and the ¹⁴Chrono Dating Laboratory at Queen's University Belfast, UK). With the exception of the basal radiocarbon date that was performed on gastropod shells, the other radiocarbon dates were obtained from *P. oceanica* sheath remains (Table 1). The ¹⁴C dates were calibrated using the marine13 radiocarbon age calibration curve (Reimer *et al.* 2013) taking into account a local Delta R of 23 ± 71 years (Siani *et al.* 2000) (Table 1). An

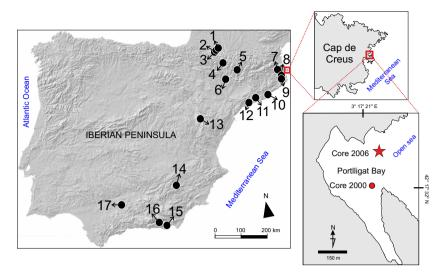


Fig. 1. Location of the drilling point of 'core 2006' (red star) in the Posidonia oceanica bed in the NW Mediterranean Sea (Portlligat Bay, Cape Creus, Spain). The location of the previously studied 'core 2000' (red dot; López-Sáez et al. 2009; López-Merino et al. 2015) and other palaeoenvironmental records cited in the text are also indicated: (1) Biscaye bog (Rius et al. 2011), (2) Lake Lourdes (Rius et al. 2011), (3) Col d'Ech (Rius, Vannière & Galop 2012), (4) Basa de la Mora (Pérez-Sanz et al. 2013), (5) Montcortès Lake (Rull et al. 2011), (6) Estanya Lake (Riera, Wansard & Julià 2004), (7) Castelló d'Empúries (Burjachs et al. 2005; Ejarque et al. 2016), (8) Sobrestany (Parra, van Campo & Otto 2005), (9) Ullastret (Riera & Esteban 1994), (10) Besós (Riera & Esteban 1994), (11) Cubelles (Riera & Esteban 1994), (12) Creixell (Burjachs & Schulte 2003), (13) Villarquemado (Aranbarri et al. 2014), (14) El Sabinar (Carrión et al. 2004), (15) San Rafael (Pantaleón-Cano et al. 2003), (16) Gádor (Carrión et al. 2003), (17) Zoñar Lake (Martín-Puertas et al. 2008).

Table 1. Radiocarbon dates in the Posidonia oceanica mat sediment 'core 2006'

Laboratory code	Material type	Sample	Depth (cm)	AMS ¹⁴ C date BP	cal. yr вр (2σ range)*	Probability (%)	Median probability
OS-59949	Posidonia sheaths	I-20	23.84	645 ± 25	0–4	0.3	261
					60-434	99.7	
OS-59950	Posidonia sheaths	I-60	71.52	1150 ± 30	540-846	100	687
OS-59952	Posidonia sheaths	I-90	107.28	1710 ± 25	1064-1384	100	1241
OS-59954	Posidonia sheaths	I-126	150.19	2010 ± 65	1331-1782	100	1550
OS-59955	Posidonia sheaths	II-50	173.64	2220 ± 50	1566-1993	100	1792
OS-59956	Posidonia sheaths	II-100	234.43	2860 ± 30	2359-2739	100	2580
OS-59953	Posidonia sheaths	II-156	301.19	3550 ± 30	3218-3602	100	3416
UBA-25344	Posidonia sheaths	III-119	329.06	3825 ± 29	3552-3957	100	3747
OS-59981	Posidonia sheaths	III-156	379.26	4320 ± 35	4166-4651	99.9	4419
					4669-4671	0.1	
D-AMS 009118	Posidonia sheaths	IV-98	413.6	4638 ± 29	4592-5041	100	4836
D-AMS 009119	Posidonia sheaths	IV-113	436.37	5017 ± 30	5117-5555	100	5349
UBA-25345	Posidonia sheaths	IV-123	450.6	5087 ± 31	5266-5581	100	5418
OS-59925	Gastropod shells	IV-126	497.56	5370 ± 30	5574–5886	100	5717

^{*}Calibration dataset: marine13.14C, Delta R = 23 ± 71 years.

age-depth model was built using the dates and the year the core was collected was added as the age of the sediment-water interface with an error of ±5 years. This age-depth model was generated using a Bayesian approach with the software Bacon 2.2 (Blaauw & Christen 2011) and indicates that the P. oceanica mat sediment core encompasses the last ~5800 years (Fig. 2).

PALYNOLOGICAL, MICROCHARCOAL AND MAGNETIC SUSCEPTIBILITY ANALYSES IN 'CORE 2006'

The 'core 2006' was sliced every 1 cm and samples were oven-dried at 70 °C at the CEAB-CSIC (Blanes, Spain). Magnetic susceptibility was measured using a Bartington MS2 susceptibility meter with the MS2B sensor in 119 samples packaged in 10 cm³ plastic pots at room temperature at Brunel University London (UK). The measurements were conducted at low frequency and on the 0.1 sensitivity setting. Each sample was measured twice, in non-consecutive measurements, with air readings before and after each measurement to adjust for drift correction. The average of the two corrected measurements was taken as the final value (κ). The low-field κ values were normalised with respect to sample mass (χ in m³ kg⁻¹).

A total of 53 samples were taken for palynological analysis. The analysis was performed at Brunel University London (UK). The average sample volume used was 3.4 cm3. Lycopodium tablets were added at the beginning of the chemical treatment (Stockmarr 1971). The analysis was performed following standard procedures (Fægri &

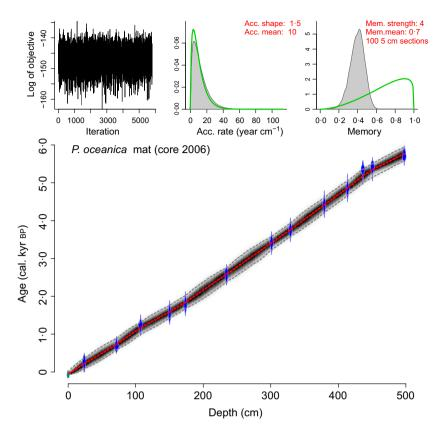


Fig. 2. Age-depth model for the Posidonia oceanica mat sediment 'core 2006'. Upper left: Markov Chain Monte Carlo iterations. showing a stationary distribution with little structure among iterations. Upper middle: prior (green curve) and posterior (filled grey curve) distribution of accumulation rates. The mean accumulation rate was set to 10 year cm⁻¹. Upper right: the prior and posterior probability distributions for memory (i.e. autocorrelation strength). Lower plot: age-depth Bacon model. Individual radiocarbon dates are shown in probability density functions of calibrated ages. The grey area indicates the uncertainty envelope of the age model with grey dashed curves indicating 95% confidence intervals and the red dashed curve shows the 'best' model based on the weighted mean age for each depth.

Iversen 1989). Residual fractions were sieved through 125 and 10 µm nylon mesh sieves and final residues were mounted on slides in glycerol. Palynological identification and counting were completed at ×400 on an Olympus BX40 light microscope (London, UK), and at ×1000 using immersion oil for more delicate identifications, supported by the Brunel pollen reference collection and atlases (Reille 1992, 1995, 1998). Terrestrial pollen sum consisted of a minimum of 300 non-reworked pollen grains per sample when possible (average = 296; median = 306), excluding fern, fungal and algal spores as well as other non-pollen palynomorphs. Reworked pollen grains (broken, corroded, degraded and/or crumpled) were also counted. Palynological zones were identified by stratigraphically constrained cluster analysis by sum-of-squares (CONISS) including the terrestrial pollen types with percentages larger than 2.5%. Percentages were recalculated and square-root transformed prior to analysis. Diagrams were plotted and CONISS analysis performed with Psimpoll 4.27 (Bennett 2009).

Microcharcoal counts were performed on the same slides used for palynological analysis. Microcharcoal particles (10–125 µm) were identified following Turner, Roberts & Jones (2008), measuring their longest axis (Mooney & Tinner 2011), and counted until at least 200 items (sum of microcharcoal particles and *Lycopodium* spores) were reached (Finsinger & Tinner 2005). Charcoal accumulation rates (CHAR, number of particles cm⁻² year⁻¹) were then calculated.

GLOMALIN-RELATED SOIL PROTEIN ANALYSIS IN 'CORE 2000'

Glomalin-related soil protein extraction was undertaken on 29 samples of 'core 2000' at The University of Queensland (Australia) to extend the previously published ~1250 year old record (23 samples; López-Merino *et al.* 2015) back to ~4500 years ago. Samples were

oven-dried at 60 °C and the GRSP content was analysed following the procedures described by Wright & Upadhyaya (1996, 1998) to obtain Bradford-reactive soil protein (BRSP) and immunoreactive soil protein (IRSP) pools. Samples were extracted with 100 mM of Na₄O₇P₂ (pH = 9) for 1 h at 120 °C for BRSP analysis, while samples were extracted with 50 mM of Na₃C₆H₅O₇ (pH = 8) for 30 min at 120 °C for IRSP analysis. Bradford-reactive soil protein concentrations were determined using the Bradford dye-binding assay with protein dye reagent (Bio-Rad Laboratories) and bovine serum albumin (Sigma-Aldrich, St. Louis, MO, USA) as the standard and they were read at 595 nm in a spectrophotometer (Model 680; Bio-Rad Laboratories, Philadelphia, PA, USA). Based on BRSP concentrations, solutions containing 0.02 µg of protein per well (Dynex 96 well polyvinyl chloride u-bottom plates; Dynex Technologies, Chantilly, VA, USA) were prepared for IRSP analysis. Immunoreactive soil protein was analysed with an indirect enzyme-linked immunosorbent assay with a monoclonal antibody MAb 32B11 against spores of arbuscular mycorrhizal fungi (AMF; Wright & Upadhyaya 1996). Due to the lack of a commercial standard, IRSP values are shown as unit-less measurements, providing a comparative mean to test the relative amount of GRSP from different soils tested in a similar way, using the same standard curve (Adame et al. 2012).

Results

Four palynological zones (P-1 to P-4) summarise the Portlligat Bay vegetation history (Fig. 3). Palynological (Fig. 3), CHAR, magnetic susceptibility and GRSP (Fig. 4) data are described following the palynological zones.

Zone P-1 (480-368.5 cm, $\sim 5.6-4.3$ cal. kyr BP): *Pinus* occurs in low values (10-20%). Deciduous *Quercus* is the mesophyte with the largest percentages (15-35%). Among the




Fig. 3. © 2017 The Authors. Journal of Ecology published by John Wiley & Sons Ltd on behalf of British Ecological Society, Journal of Ecology




Fig. 3. Percentage palynological diagram of the Portlligat Bay *Posidonia oceanica* mat sediment 'core 2006' plotted against age. The filled silhouettes show the percentage curves of the taxa, while the white silhouettes show the $\times 10$ exaggeration curves. Dots represent percentages below 0.5%. The constrained cluster analysis zonation is also included. Note that the Fungal spores undiff., Foraminifera linings and Total reworked curves have different scales than the other palynological taxa.

Mediterranean taxa, *Q. suber*, evergreen *Quercus* and *Pistacia* have large values (~10% each), while *Phillyrea* and *Olea* present lower values. The most important shrub taxa are *Erica*-t. (15–20%) and *Cistus*-t. (2–10%). Herbs are dominated by Poaceae, Cichorioideae, Amaranthaceae, Cyperaceae, Asteroideae, *Plantago* spp. and Urticaceae (10–30%). Charcoal accumulation rates values are first high and they drop at ~5·3 cal. kyr BP. Magnetic susceptibility values are low in the oldest samples, although they rise and peak at the end of the zone. A similar pattern is found in the fungal spore record. Neorhabdocoela oocytes and *Spirogyra* are present. Percentages of reworked pollen are high (40–90%).

Zone P-2 (368·5–142·5 cm, ~4·3–1·5 cal. kyr BP): *Pinus* occurs in larger values (20–50%) but gradually decreases from ~2·0 cal. kyr BP onwards. Deciduous *Quercus* percentages also decrease slightly (10–20%). *Q. suber, Pistacia* and *Phillyrea* have lower values, while evergreen *Quercus* presents higher ones. *Erica*-t. dominates the shrub component (15–20%). Herbaceous percentages are low (<10%), although Cichorioideae, *Plantago* and *Thalictrum* values increase from ~2·0 cal. kyr BP. The GRSP record shows three periods with

lower values coeval with the presence of *Olea*, *Cerealia*-t., *Cannabis/Humulus*-t. and *Juglans* pollen. CHAR values are low, although they rise from ~2·0 cal. kyr BP onwards peaking at ~1·8–1·6 cal. kyr BP. Magnetic susceptibility values show peaking values. Fungal spore abundance drops from the onset of zone P-2 and remains low until ~3·0 cal. kyr BP (265 cm), when they increase and show a see-saw pattern. Neorhabdocoela oocytes and *Spirogyra* occur in trace amounts. Percentages of reworked pollen are relatively lower (30–60%).

Zone P-3 (142·5–63 cm, ~1·5–0·6 cal. kyr bp): *Pinus* has lower values compared to zone P-2 (10–30%). Deciduous *Quercus* values decrease (~15%). Evergreen *Quercus* and *Q. suber* have lower percentages, while *Pistacia* are higher. The shrub component increases, with *Erica*-t. the most dominant taxa (~20%), along with *Cistus*-t. (5–10%), *Cytisus/Genista*-t., *Helianthemum*-t. and *Calluna*. Herbs percentages increase (10–30%), with Poaceae, Amaranthaceae, Cichorioideae, *Artemisia*, Asteroideae, *Plantago*, Urticaceae and *Thalictrum* as the main types. The GRSP record shows two periods of decreasing values coeval with the presence of *Olea*, Cerealia-t., *Cannabis/Humulus*-t., *Castanea*, *Juglans*

and Vitis pollen. CHAR values have a see-saw pattern. Magnetic susceptibility values and foraminifera linings percentages follow increasing trends. Fungal spore abundance is high. Neorhabdocoela oocytes and Spirogyra presence increase. Percentages of reworked pollen also increase.

Zone P-4 (63–13 cm, <~0.6 cal. kyr BP): *Pinus* abundance is high (40-45%), while deciduous Quercus values are low (~10%). Evergreen Ouercus, O. suber, Phillyrea and Pistacia are lower or at a similar value compared with those in zone P-3. The shrub component decreases, Erica-t. in particular (<10%). Herbs are well represented (~25%) with Amaranthaceae, Poaceae, Cichorioideae, Plantago, Urticaceae, Artemisia, Cardueae, Centaurea jacea-t., Brassicaceae, Thalictrum and Caryophyllaceae as the main components. Olea, Castanea, Juglans, Vitis, Cannabis/Humulus-t. and Cerealia-t. have an important presence, and GRSP values are lower when they peak. CHAR values are relatively high. Magnetic susceptibility peaks at the onset of the zone. Foraminifera linings and fungal spore values are high and also peak at the beginning of the zone. Neorhabdocoela oocytes and Spirogyra percentages are similar to those recorded in zone P-3.

Discussion

CONTINENTAL LANDSCAPE AND FIRE HISTORY

Evidence from the western Mediterranean basin between 40°N and 45°N latitudes shows an increase in fires from ~8 cal. kyr BP up to around 5 cal. kyr BP, when a drop in the frequency of fires occurred (Vannière et al. 2011). In the Portlligat record, CHAR values are high from the onset of the record up to ~5.3 cal. kyr BP (Fig. 4). This phase with fires is also detected regionally in the Pyrenees and has been linked to the increased summer temperature during the Holocene Thermal Maximum (Rius et al. 2011; Rius, Vannière & Galop 2012), and to the development of the mesophytic forest with low amounts of Pinus and high lake levels (Pérez-Sanz et al. 2013). Neorhabdocoela oocytes and Spirogyra, indicative of freshwater, occur during this phase of the Portlligat record (Fig. 3), pointing to increased freshwater discharge in the bay due to the more humid conditions. The high values of reworked pollen found in this interval could be linked to it as well, as larger river discharge would deliver higher amounts of damaged pollen (Fig. 4).

In the Portlligat record, CHAR is low from 5.3 to ~2.0-1.8 cal. kyr BP which concurs with other regional records (Rius et al. 2011; Rius, Vannière & Galop 2012; Pérez-Sanz et al. 2013). The inferred landscape is also characterised by the higher representation of Pinus (Fig. 3), suggestive of increased aridity. The shift from Q. suber to evergreen Quercus, along with the lower values of freshwater indicators, supports this interpretation (Fig. 3). The nearby Sobrestany pollen record also shows an increase in Pinus and evergreen Quercus and a decrease in Q. suber during this time (Parra, van Campo & Otto 2005). The aridity trend is also recorded in other Iberian records by the expansion of Pinus, sclerophyllous and/or steppe taxa (Carrión et al. 2003, 2004;

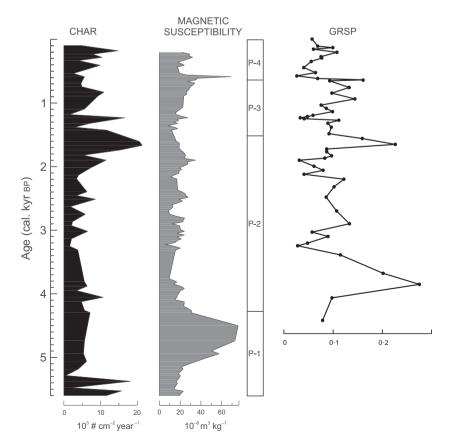


Fig. 4. Charcoal accumulation rate (CHAR) and magnetic susceptibility values from the Posidonia oceanica mat sediment 'core 2006' plotted against age. The last ~4.5 cal. kyr BP record of GRSP from the P. oceanica mat sediment 'core 2000' is also shown. The chronology of 'core 2000' was developed by Serrano et al. (2012). The topmost part of the GRSP record (last ~1250 years) published in López-Merino et al. (2015).

© 2017 The Authors. Journal of Ecology published by John Wiley & Sons Ltd on behalf of British Ecological Society, Journal of Ecology

Pantaleón-Cano et al. 2003; Martín-Puertas et al. 2008; Pérez-Sanz et al. 2013; Aranbarri et al. 2014).

The main period of cultivation apparently occurred in Roman (~2.2 cal. kyr BP) and especially from Medieval times (~1.5 cal. kyr BP) onwards, with Olea, Cerealia-t., Cannabis/ Humulus-t., Juglans, Castanea and Vitis presenting highest percentages at Portlligat (Fig. 3). The development of crops is coeval with high CHAR values (Fig. 4), suggesting that human-induced fires were used to open up the landscape and expand the area of cultivated land. Deciduous and evergreen Quercus were the most impacted taxa (Fig. 3). The rise in crops from the Roman period onwards is also a common occurrence in other pollen records in the region (Riera & Esteban 1994; Riera, Wansard & Julià 2004; Burjachs et al. 2005; Parra, van Campo & Otto 2005; López-Sáez et al. 2009; Rull et al. 2011; Ejarque et al. 2016). The presence of freshwater indicators, together with higher values of reworked pollen (Figs. 3 and 4), may indicate moister conditions again.

LAND-USE CHANGE AND ITS IMPACT ON THE CONTINENTAL LANDSCAPE

Emran, Gispert & Pardini (2012) measured present GRSP levels under different terrestrial vegetation communities in the study area where the Posidonia mat cores were taken (Cape Creus, NE Spain, Fig. 1). They found that GRSP production was lower in cultivated soils (under vines and olive groves) than in non-cultivated soils. By the last twelve centuries of land-use change with the GRSP record from the P. oceanica mat 'core 2000', López-Merino et al. (2015) found that when indicators of crops (e.g. Cerealia-t., Cannabis/Humulus-t., Vitis, Juglans, Castanea and Olea) increased, the GRSP content decreased accordingly. The GRSP perturbation linked to anthropogenic activities is related to the impact of cultivation practices on the AMF, symbionts with the roots of most terrestrial plants that produce GRSP. Arbuscular mycorrhizal fungi have a significant role in continental soil ecosystems' functioning and quality (e.g. Wright & Upadhyaya 1998; Rillig et al. 2001; Rillig & Steinberg 2002). López-Merino et al. (2015) suggested the use of GRSP measured in the anoxic seagrass mat as a palaeo-proxy of continental soil quality. In this new study, the GRSP record of 'core 2000' is extended

down to ~4.5 cal. kyr BP, and compared with the palynological indicators of potential crops detected in 'core 2006'. Notwithstanding the chronological uncertainties of comparing two cores with independent age-based chronologies, drops in the GRSP record match with increasing indicators of potential crops (Fig. 5). Six periods with decreasing trends in GRSP and increasing land-use change indicators are identified at ~3.4–2.9 (Late Bronze Age), ~2.6–2.3 (Iron Age), ~2.2–1.7 (Roman times), ~1.5–1.0 (Visigothic times), ~0.9–0.7 (Medieval times), and <~0.6 (Late Medieval to present times) cal. kyr BP (Fig. 5).

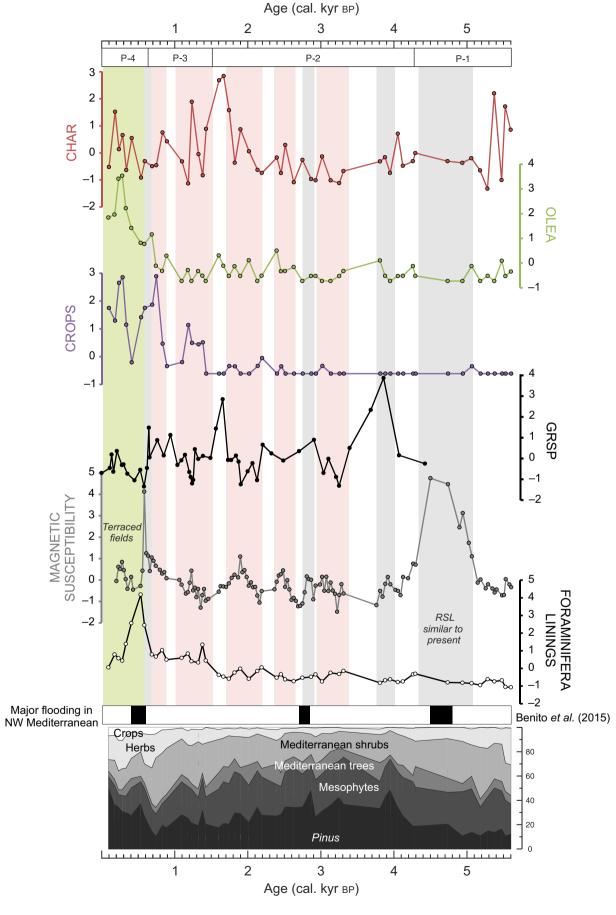
Importantly, GRSP represents a sizeable portion of the terrestrial carbon pool (4–8% of soil carbon; Rillig *et al.* 2003); therefore alterations in the AMF hyphae and the production of GRSP have a direct effect on the terrestrial carbon storage (e.g. Rillig *et al.* 2001; Wilson *et al.* 2009). This new study provides further evidence of the long-term impact of anthropogenic activities on important soil ecological features that may play a key role under the rising CO₂ atmospheric levels (Treseder & Allen 2000).

IMPACT OF CLIMATE AND LAND-USE CHANGE ON THE MARINE POSIDONIA MEADOWS

The establishment of crops had an impact on the continental soil quality and terrestrial carbon storage during the Late Holocene (Fig. 5). Considering that the seagrass ecosystem is an important carbon sink located in coastal areas, did agriculture and/or other environmental changes have an effect on the functioning of the *P. oceanica* system? Many human pressures have been linked to the recent decline of *P. oceanica* meadows in the Mediterranean coastal zone (Marbà, Díaz-Almela & Duarte 2014). Most of these anthropogenic impacts have a recent origin or their intensification have occurred after the Industrial Revolution. Adding a palaeoecological perspective to reconstruct environmental impacts on seagrasses could inform the restoration and management of the very sensitive seagrass meadows.

Magnetic susceptibility in a sample depends on its mineralogical composition, and its increases are related to the presence of ferromagnetic minerals (Thompson & Oldfield 1986). In *Posidonia* mats, due to their marine location, diamagnetic materials

Fig. 5. Linking environmental changes (climate- and human-induced) with perturbations on the terrestrial and coastal systems for the last ~5.6 cal. kyr BP in the Portlligat Bay (western Mediterranean) inferred by the palaeoecological study of *Posidonia oceanica* mats. From top to bottom: CHAR represents charcoal accumulation rates related to fire activity; *Olea* and crops (Cerealia-t., *Cannabis/Humulus*-t., *Juglans, Castanea* and *Vitis*) are palynological indicators of potential crops that account for land-use changes; GRSP (glomalin-related soil protein) content is a proxy for changes in the continental soil quality; magnetic susceptibility indicates changes in the seagrass mat organic/inorganic content, higher values interpreted as enhanced loadings of terrigenous material; Foraminifera linings account for eutrophication of the bay waters due to the extensification of the agrarian activities. 'Red bands' highlight periods with increased land-use change and fire activity that affected the continental soil quality (decreases in GRSP) and the coastal seagrass mat sediments (increases in magnetic susceptibility). The most recent 'green band' highlights also a moment in which land-use change is detected, disturbing the continental soil quality; however, the seagrass mat does not reflect an increase in magnetic susceptibility. This fact is linked to the onset of the olive tree and vine terrace farming in the area (Franquesa i Codinach 1995). 'Grey bands' highlight four phases in which higher values of magnetic susceptibility are not linked to land-use change and decreasing trends in GRSP. Three of them are likely related to major flooding events in the NW Mediterranean area (Benito *et al.* 2015), although one of them remains unexplained. CHAR, *Olea*, crops, GRSP, magnetic susceptibility and Foraminifera linings values have been standardised (Z-scores) for comparison purposes. CHAR, palynological and magnetic susceptibility data are from 'core 2006', while GRSP is from 'core 2000'.



© 2017 The Authors. Journal of Ecology published by John Wiley & Sons Ltd on behalf of British Ecological Society, Journal of Ecology

(carbonates and organic matter) are the main components of the mat (Serrano et al. 2012). Hence, increases in magnetic susceptibility may be indicative of higher loadings of ferromagnetic minerals derived from soil erosion. When comparing the magnetic susceptibility record with the palynological indicators of potential crops and the record of GRSP, it could be seen that for the last ~3.4 cal. kyr BP increases in magnetic susceptibility are coeval with five of the six above mentioned inferred periods of land-use change: ~3.4-2.9 (Late Bronze Age), ~2.6-2.3 (Iron Age), $\sim 2.2-1.7$ (Roman times), $\sim 1.5-1.0$ (Visigothic times) and ~0.9–0.7 (Medieval times) cal. kyr BP (Fig. 5). This means that soil erosion triggered by anthropogenic activities was most likely responsible for the detected changes in the magnetic susceptibility. Interestingly, the most recent period of inferred land-use change (<~0.6 cal. kyr BP, Medieval to present times) is not linked to higher magnetic susceptibility values despite being the phase with the highest presence of crops. This could be related to the olive tree and vine terrace farming in the area (Franquesa i Codinach 1995), as terraced fields limit the amount of soil erosion (Montgomery 2007).

Four peaks in the magnetic susceptibility record are not linked to land-use change and other factors apart from human-induced soil erosion due to farming have to be found. These increases in magnetic susceptibility are detected at $\sim 5.1-4.3$, $\sim 4.0-3.8$, $\sim 2.9-2.8$ and ~ 0.6 cal. kyr BP (Fig. 5). Major events of flooding in the NW Mediterranean area during the Late Holocene have been reconstructed at ~4.8-4.5, ~2.75 and ~0.5 cal. kyr BP (Benito et al. 2015), and three of the four peaks in the magnetic susceptibility values are likely to reflect these major flooding events that would mean a loading of terrigenous material due to hydrological changes. The higher values at ~4.0-3.8 cal. kyr BP remain, however, unexplained. In addition, the larger peak in magnetic susceptibility detected at ~5·1-4·3 cal. kyr BP is contemporaneous not only to a major flooding event but also to the stabilisation of the relative sea-level (RSL). Relative sea-level rose continuously throughout the Holocene with a deceleration after ~5.0-4.0 cal. kyr BP, when the RSL approached the present level (Vacchi et al. 2016). The coupling of two environmental forcings might explain the enhanced soil erosion triggering the largest increase in the magnetic susceptibility. This sequence of events warn what may happen in the near future if several impacts combine together to initiate ecological shifts in seagrass-dominated ecosystems.

At the *Posidonia* meadows scale, higher loading of terrigenous materials would most likely cause a decrease in the health of the meadows, as the material would dilute the biogenic carbonates deposited and potentially lead to a decline in the assemblage of calcifying organisms sustained by the meadows, a decline in seagrass productivity and a loss in biodiversity (Short & Wyllie-Echeverria 1996; Montefalcone *et al.* 2015). Thus, since the Late Holocene, soil erosion induced by major flooding events and land-use change in the NW Mediterranean area has probably disturbed *Posidonia* meadows at Portlligat Bay, potentially affecting the meadows' health and, hence, disturbing the mat carbon accumulation dynamics.

Finally, the extensification of agrarian activities from Roman and Medieval times onwards is not only reflected in the matinferred continental soil erosion record, but also in the coastal environment with the rise in the abundance of foraminifera linings. It is plausible that species tolerant to low oxygen concentrations and high organic fluxes dominated the benthic assemblages (Thibodeau, de Vernal & Mucci 2006), likely indicating significant changes in bottom water conditions (Fig. 5) due to river-induced eutrophication and anoxia (Brasier 1995). However, the establishment of terraced fields reduced not only the terrigenous loading to the coastal environment but also the eutrophication levels, as the abundance of foraminifera linings has fallen in the last few centuries (Fig. 5).

THE IMPORTANCE OF A PALAEOECOLOGICAL PERSPECTIVE FOR SEAGRASS ECOSYSTEM MANAGEMENT

On the one hand, this work provides a detailed record of land-use and climate change derived from seagrass mats of P. oceanica. Therefore, coastal landscapes, which have few or no on-land palaeoecological sites, could be reconstructed by investigating adjacent shallow marine seagrass mats (López-Sáez et al. 2009). On the other hand, the proposed combination of palaeoecological proxies have delivered longterm data-series that provide useful information to test the palaeoecological potential of Posidonia mats by detecting long-term environmental dynamics that affected P. oceanica system, and thus providing clues for habitat restoration at a coastal marine scale. First, the microcharcoal record agrees with regional trends, showing the reliability of Posidonia mats for the reconstruction of regional fire history. Furthermore, palynological data have provided a detailed reconstruction of the landscape, identifying periods of enhanced agrarian activity, especially from Roman and Medieval times (Fig. 5). Second, we provide evidence to suggest that the impact of long-term land-use changes on the continental soil AMF microbiota affecting soil quality can be identified in the GRSP analysis in Posidonia mats. Third, phases with higher anthropogenic and climate stressors at continental scale are mirrored in the Posidonia mat archives. On one hand, the coastal environment is affected by agrarian-induced eutrophication since Roman and Medieval times. On the other hand, enlarged coverage of crops (Fig. 5) and major flooding events reconstructed for the NW Mediterranean area (Benito et al. 2015) resulted in increased levels of soil erosion - reconstructed by the increasing values in magnetic susceptibility that impacted on the Posidonia mat inorganic content and most probably on mat carbon accumulation dynamics.

The threats to *P. oceanica* meadows, accelerating loss rates, are mainly related to chemical (e.g. urban waste discharges and eutrophication) and mechanical (e.g. fish farming, trawl fishing, anchoring and coastal development) processes (e.g. Waycott *et al.* 2009). However, this research shows that land-use and climate changes, although not being the main factors inducing seagrass meadows disappearance, have affected the properties of the *Posidonia* mat, likely impacting

the meadow health and their carbon accumulation dynamics during the Late Holocene. Further research is required to fully understand long-term seagrass ecosystem dynamics in response to Holocene environmental disturbances. As CO2 emissions are projected to increase dramatically and coastal development in the Mediterranean continues, any single step in restoring seagrass meadows and their carbon sink capacity is important. This new research recommends taking into account the catchment scale (e.g. reducing soil run-off) in the Mediterranean coastal areas in order to manage and protect the important socio-economic ecosystem services that seagrass meadows provide.

Authors' contributions

L.L.M., O.S., A.M.C. and M.A.M. conceived the ideas and designed the methodology; O.S. and M.A.M. performed the fieldwork; L.L.M., N.R.C.R. and M.F.A. collected the data; L.L.M. and A.M.C. analysed the data; L.L.M. led the writing of the manuscript. All authors contributed critically to the drafts and gave final approval for publication.

Acknowledgements

L.L.-M. is funded by The Leverhulme Trust towards an Early Career Fellowship (ECF-2013-530, Posidonia as environmental archive: long-term ecology and conservation views). The study was also supported by the Spanish Ministry of Economy and Competitiveness, SUMILEN project (CTM2013-47728-R, Advances in sampling techniques, biogeochemical characterisation, and quantification of the millenary deposits of seagrasses), and the Spanish Autonomous Organism of National Parks, PALEOPARK project (ref. 1104, Millenary changes in the ecosystems of insular National Parks: perturbations, resilience, and trends after the seagrass archives). We thank Amanda Mankarious for the palynological extractions; Tom Hoyle, Suzanne Leroy, Manuel Sala and Saúl Manzano for their help at different stages; the editors and anonymous reviewers for their very useful remarks that have improved greatly the manuscript; and Tim Mighall for kindly correcting the English of the final manuscript. This is a publication of the Group of Benthic Ecology 2014 SGR 120.

Data accessibility

Data collected in this study (palynology, microcharcoal, magnetic susceptibility and glomalin-related soil protein) are available at figshare, https://doi.org/10. 17633/rd.brunel.4210185.v1 (López-Merino et al. 2016).

References

- Adame, M.P., Wright, S.F., Grinham, A., Lobb, K., Reymond, C.E. & Lovelock, C.E. (2012) Terrestrial-marine connectivity: patterns of terrestrial soil carbon deposition in coastal sediments determined by analysis of glomalin related soil protein. Limnology and Oceanography, 57, 1492-1502.
- Aranbarri, J., González-Sampériz, P., Valero-Garcés, B. et al. (2014) Rapid climatic changes and resilient vegetation during the Lateglacial and Holocene in a continental region of south-western Europe. Global and Planetary $Change, \ 114, \ 50-65.$
- Arnaud-Haond, S., Duarte, C.M., Diaz-Almela, E., Marbà, N., Sintes, T. & Serrão, E.A. (2012) Implications of extreme life span in clonal organisms: millenary clones in meadows of the threatened seagrass Posidonia oceanica. PLoS ONE, 7, e30454.
- Benito, G., Macklin, M.G., Zielhofer, C., Jones, A.F. & Machado, M.J. (2015) Holocene flooding and climate change in the Mediterranean. Catena, 130, 13-33.
- Bennett, K.D. (2009) Documentation for psimpoll 4.27 and pscomb 1.03. C programs for plotting pollen diagrams and analysing pollen data. The 14Chrono Centre, Archaeology and Palaeoecology, Queen's University of Belfast, Belfast, UK. Available at: http://www.chrono.qub.ac.uk/psimpoll/ psimpoll.html.

- Blaauw, M. & Christen, J.A. (2011) Flexible paleoclimate age-depth models using an autoregressive gamma process. Bayesian Analysis, 6, 457-474.
- Brasier, M.D. (1995) Fossil indicators of nutrient levels, 1: Eutrophication and climate change, Marine Palaeoenvironmental Analysis from Fossils, Vol. 83 (eds D.W.J. Bosence & P.A. Allison), pp. 113-132. Geological Society Special Publication, London, UK.
- Burjachs, F. & Schulte, L. (2003) El paisatge vegetal del Penedès entre la Prehistòria i el Món Antic. Territoris antics a la Mediterrània i a la Cossetània oriental (eds J. Guitart, J.M. Palet & M. Prevosti), pp. 249-254, Departament de Cultura, Generalitat de Catalunya, Barcelona, Spain.
- Burjachs, F., Bach, J., Buxó, R., Llàcer, P., McGlade, J., Picazo, M., Piqué, R. & Ros, M.T. (2005) El territori d'Emporion i les seves dades paleoambientals. Empúries, 54, 21-28.
- Carrión, J.S., Sánchez-Gómez, P., Mora, J.F., Yll, R. & Chaín, C. (2003) Holocene vegetation dynamics, fire and grazing in the Sierra de Gádor, southern Spain. The Holocene. 13, 839-849.
- Carrión, J.S., Yll, E.I., Willis, K.J. & Sánchez, P. (2004) Holocene forest history of the eastern plateaux in the Segura Mountains (Murcia, southeastern Spain). Review of Palaeobotany and Palynology, 132, 219-236.
- Duarte, C.M., Middelburg, J.J. & Caraco, N. (2005) Major role of marine vegetation on the oceanic carbon cycle. Biogeosciences, 2, 1-8.
- Ejarque, A., Julià, R., Reed, J.M., Mesquita-Joanes, F., Marco-Barba, J. & Riera, S. (2016) Coastal evolution in a Mediterranean microtidal zone: Mid to Late Holocene natural dynamics and human management of the Castelló lagoon, NE Spain. PLoS ONE, 11, e0155446.
- Emran, M., Gispert, M. & Pardini, G. (2012) Patterns of soil organic carbon, glomalin and structural stability in abandoned Mediterranean terraced lands. European Journal of Soil Science, 63, 637-649.
- Fægri, K. & Iversen, J. (1989) Textbook of Pollen Analysis, IV edn (eds K. Fægri, P.E. Kaland & K. Krzywinski). Wiley, Chichester, UK.
- Finsinger, W. & Tinner, W. (2005) Minimum count sums for charcoal-concentration estimates in pollen slides: accuracy and potential errors. The Holocene, 15, 293-297.
- Fourgurean, J.W., Duarte, C.M., Kennedy, H. et al. (2012) Seagrass ecosystems as globally significant carbon stock. Nature Geosciences, 5, 505-509.
- Franquesa i Codinach, T. (1995) El paisatge vegetal de la península del Cap de Creus. Arxius de la Secció de Ciències 109. Institut d'Estudis Catalans, Barcelona, Spain,
- Greiner, J.T., McGlathery, K.J., Gunnell, J. & McKee, B.A. (2013) Seagrass restoration enhances "blue carbon" sequestration in coastal waters. PLoS ONE. 8. e72469.
- López-Merino, L., Serrano, O., Adame, M.F., Mateo, M.A. & Martínez Cortizas, A. (2015) Glomalin accumulated in seagrass sediments reveals past alterations in soil quality due to land-use change. Global and Planetary Change, 133 87-95
- López-Merino, L., Colas-Ruiz, N.R., Adame, M.F., Serrano, O., Martínez Cortizas, A. & Mateo, M.A. (2016) Database_Lopez-Merino et al_Journal of Ecology.xls. figshare. https://doi.org/10.17633/rd.brunel.4210185.v1
- López-Sáez, J.A., López-Merino, L., Mateo, M.A., Serrano, O., Pérez-Díaz, S. & Serrano, L. (2009) Palaeoecological potential of the marine organic deposits of Posidonia oceanica: a case study in the NE Iberian Peninsula. Palaeogeography, Palaeoclimatology, Palaeoecology, 271, 215–224.
- Marbà, N., Díaz-Almela, E. & Duarte, C.M. (2014) Mediterranean seagrass (Posidonia oceanica) loss between 1842 and 2009. Biological Conservation, **176**, 183–190.
- Marbà, N. & Duarte, C.M. (2010) Mediterranean warming triggers seagrass (Posidonia oceanica) shoot mortality. Global Change Biology, 16, 2366-2375.
- Marbà, N., Arias-Ortiz, A., Masqué, P., Kendrick, G.A., Mazarrasa, I., Bastyan, G.R., Garcia-Orellana, J. & Duarte, C.M. (2015) Impact of seagrass loss and subsequent revegetation on carbon sequestration and stocks. Journal of Ecol-
- Martín-Puertas, C., Valero-Garcés, B.L., Mata, M.P., González-Sampériz, P., Bao, R., Moreno, A. & Stefanova, V. (2008) Arid and humid phases in southern Spain during the last 4000 years: the Zoñar Lake record, Córdoba. The Holocene, 18, 907-921.
- Mateo, M.A., Renom, P. & Michener, R.H. (2010) Long-term stability in the production of a NW Mediterranean Posidonia oceanica (L.) Delile meadow. Palaeogeography, Palaeoclimatology, Palaeoecology, 291, 286-296.
- Mateo, M.A., Romero, J., Pérez, M., Littler, M.M. & Littler, D.S. (1997) Dynamics of millenary organic deposits resulting from the growth of the Mediterranean seagrass Posidonia oceanica. Estuarine, Coastal and Shelf Science, 44, 103-110.
- Montefalcone, M., Vassallo, P., Gatti, G., Parravicini, V., Paoli, C., Morri, C. & Bianchi, C.N. (2015) The exergy of a phase shift: ecosystem functioning

- loss in seagrass meadows of the Mediterranean Sea. Estuarine, Coastal and Shelf Science, 156, 186–194.
- Montgomery, D.R. (2007) Soil erosion and agricultural sustainability. Proceedings of the National Academy of Sciences of the United States of America, 104, 13268–13272.
- Mooney, S.D. & Tinner, W. (2011) The analysis of charcoal in peat and organic sediments. *Mires and Peat*, **7**, 1–18.
- Pantaleón-Cano, J., Yll, E.I., Pérez-Obiol, R. & Roure, J.M. (2003) Palynological evidence for vegetational history in semi-arid areas of the western Mediterranean (Almería, Spain). The Holocene, 13, 109–119.
- Parra, I., van Campo, E. & Otto, T. (2005) Análisis palinológico y radiométrico del sondeo sobrestany. Nueve milenios de historia natural e impactos humanos sobre la vegetación del Alt Empordà. *Empúries*, 54, 33–44.
- Pérez-Sanz, A., González-Sampériz, P., Moreno, A. et al. (2013) Holocene climate variability, vegetation dynamics and fire regime in central Pyrenees: the Basa de la Mora sequence (NE Spain). Ouaternary Science Reviews, 73, 149–169.
- Pergent, G., Bazairi, H., Bianchi, C.N. et al. (2012) Mediterranean Seagrass Meadows: Resilience and Contribution to Climate Change Mitigation, a Short Summary. IUCN, Gland, Switzerland and Málaga, Spain.
- Reille, M. (1992) *Pollen et Spores d'Europe et d'Afrique du Nord*. Laboratoire de Botanique Historique et Palynologie, CNRS, Marseille, France.
- Reille, M. (1995) Pollen et spores d'Europe et d'Afrique du Nord, Supplément

 1. Laboratoire de Botanique Historique et Palynologie, Marseille, France.
- Reille, M. (1998) Pollen et spores d'Europe et d'Afrique du Nord, Supplément
 2. Laboratoire de Botanique Historique et Palynologie, Marseille, France.
- Reimer, P.J., Bard, E., Bayliss, A. et al. (2013) IntCal13 and Marine13 radiocarbon age calibration curves, 0-50,000 years cal BP. Radiocarbon, 55, 1869–1887.
- Riera, S. & Esteban, A. (1994) Vegetation history and human activity during the last 6000 years on the central Catalan coast (northeastern Iberian Peninsula). Vegetation History and Archaeobotany, 3, 7–23.
- Riera, S., Wansard, G. & Julià, R. (2004) 2000-year environmental history of a karstic lake in the Mediterranean Pre-Pyrenees: the Estanya lakes (Spain). Catena. 55, 293–324.
- Rillig, M.C. & Steinberg, P.D. (2002) Glomalin production by an arbuscular mycorrhizal fungus: a mechanism of habitat modification. Soil Biology and Biochemistry, 34, 1371–1374.
- Rillig, M.C., Wright, S.F., Nichols, K.A., Schmidt, W.F. & Torn, M.S. (2001) Large contribution of arbuscular mycorrhizal fungi to soil carbon pools in tropical forest soils. *Plant and Soil*, 233, 167–177.
- Rillig, M.C., Ramsey, P.W., Morris, S. & Paul, E.A. (2003) Glomalin, an arbuscular-mycorrhizal soil protein, responds to land-use change. *Plant and Soil*. 253, 293–299.
- Rius, D., Vannière, B. & Galop, D. (2012) Holocene history of fire, vegetation and land use from the central Pyrenees (France). *Quaternary Research*, 77, 54-64
- Rius, D., Vannière, B., Galop, D. & Richard, H. (2011) Holocene fire regime changes from multiple-site sedimentary charcoal analyses in the Lourdes basin (Pyrenees, France). *Quaternary Science Reviews*, 30, 1696–1709.
- Rull, V., González-Sampériz, P., Corella, J.P., Morellón, M. & Giralt, S. (2011) Vegetation changes in the southern Pyrenean flank during the last millennium in relation to climate and human activities: the Montcortès lacustrine record. *Journal of Paleolimnology*, 46, 387–404.
- Serrano, O., Mateo, M.A., Dueñas-Bohórquez, A., Renom, P., López-Sáez, J.A. & Martínez Cortizas, A. (2011) The *Posidonia oceanica* marine sedimentary record: a Holocene archive of heavy metal pollution. *Science of the Total Environment*, 409, 4831–4840.
- Serrano, O., Mateo, M.A., Renom, P. & Julià, R. (2012) Characterization of soils beneath a *Posidonia oceanica* meadow. *Geoderma*, 185–186, 26–36.

- Serrano, O., Martínez-Cortizas, A., Mateo, M.A., Biester, H. & Bindler, R. (2013) Millennial scale impact on the marine biogeochemical cycle of mercury from early mining on the Iberian Peninsula. *Global Biogeochemical Cycles*, 27, 21–30.
- Serrano, O., Lavery, P., Masque, P., Inostroza, K., Bongiovanni, J. & Duarte, C. (2016a) Seagrass sediments reveal long-term deterioration of an estuarine ecosystem. *Global Change Biology*, 22, 1523–1531.
- Serrano, O., Davis, G., Lavery, P.S. et al. (2016b) Reconstruction of centennial-scale fluxes of chemical elements in the Australian coastal environment using seagrass archives. Science of the Total Environment, 541, 883–894.
- Short, F.T. & Wyllie-Echeverria, S. (1996) Natural and human-induced disturbance of seagrasses. Environmental Conservation, 23, 17–27.
- Siani, G., Paterne, M., Arnold, M., Bard, E., Métivier, B., Tisnerat, N. & Bassinot, F. (2000) Radiocarbon reservoir ages in the Mediterranean Sea and Black Sea. *Radiocarbon.* 42, 271–280.
- Stockmarr, J. (1971) Tablets with spores used in absolute pollen analysis. Pollen et Spores, 13, 614–621.
- Thibodeau, B., de Vernal, A. & Mucci, A. (2006) Recent eutrophication and consequent hypoxia in the bottom waters of the Lower St. Lawrence Estuary: micropaleontological and geochemical evidence. *Marine Geology*, 231, 37– 50.
- Thompson, R. & Oldfield, F. (1986) Environmental Magnetism. Allen & Unwin, London.
- Treseder, K.K. & Allen, M.F. (2000) Mycorrhizal fungi have a potential role in soil carbon storage under elevated CO₂ and nitrogen deposition. *New Phytol*ogist, 147, 189–200.
- Turner, R., Roberts, N. & Jones, M.D. (2008) Climatic pacing of Mediterranean fire histories from lake sedimentary microcharcoal. *Global and Planetary Change*, 63, 317–324.
- Vacchi, M., Marriner, N., Morhange, C., Spada, G., Fontana, A. & Rovere, A. (2016) Multiproxy assessment of Holocene relative sea-level changes in the western Mediterranean: sea level variability and improvements in the definition of the isostatic signal. *Earth-Science Reviews*, 155, 172–197.
- Vannière, B., Power, M.J., Roberts, N. et al. (2011) Circum-Mediterranean fire activity and climate changes during the mid-Holocene environmental transition (8500-2500 cal. BP). The Holocene, 21, 53–73.
- Waycott, M., Duarte, C.M., Carruthers, T.J.B. et al. (2009) Accelerating loss of seagrasses across the globe threatens coastal ecosystems. Proceedings of the National Academy of Sciences, 106, 12377–12381.
- Willis, K.J., Araújo, M.A., Bennett, K.D., Figueroa-Rangel, B., Froyd, C.A. & Myers, N. (2007) How can a knowledge of the past help to conserve the future? Biodiversity conservation and the relevance of long-term ecological studies. *Philosophical Transactions of the Royal Society B*, 362, 175–186.
- Wilson, G.W.T., Rice, C.W., Rillig, M.C., Springer, A. & Hartnett, D.C. (2009) Soil aggregation and carbon sequestration are tightly correlated with the abundance of arbuscular mycorrhizal fungi: results from long-term field experiments. *Ecology Letters*, 12, 452–461.
- Wright, S.F. & Upadhyaya, A. (1996) Extraction of an abundant and unusual protein from soil and comparison with hyphal protein of arbuscular mycorrhizal fungi. Soil Science, 161, 575–586.
- Wright, S.F. & Upadhyaya, A. (1998) A survey of soils for aggregate stability and glomalin, a glycoprotein produced by hyphae of arbuscular mycorrhizal fungi. *Plant and Soil*, 198, 97–107.

Received 29 July 2016; accepted 16 January 2017 Handling Editor: Matt McGlone